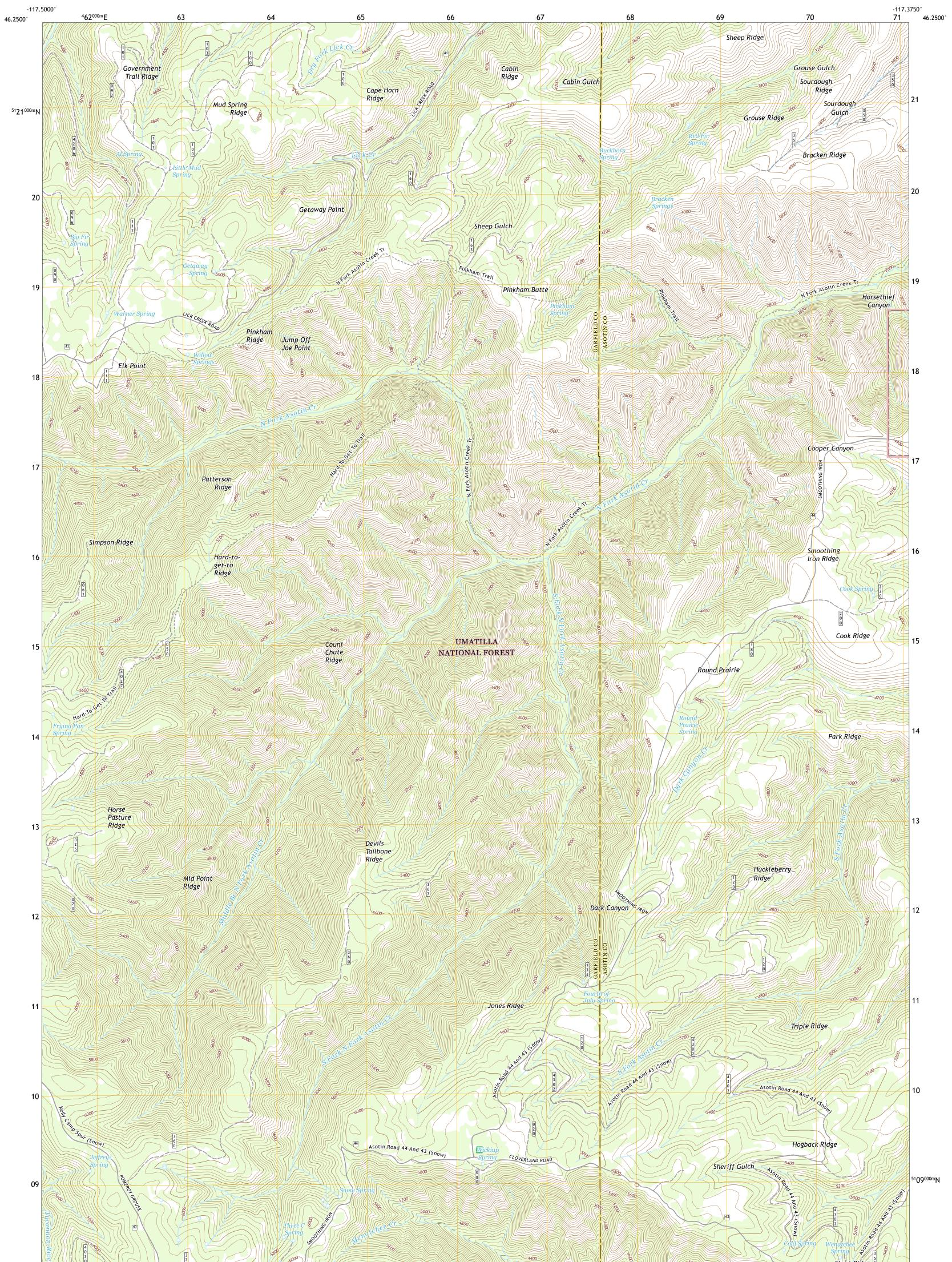




UTS STRIKE

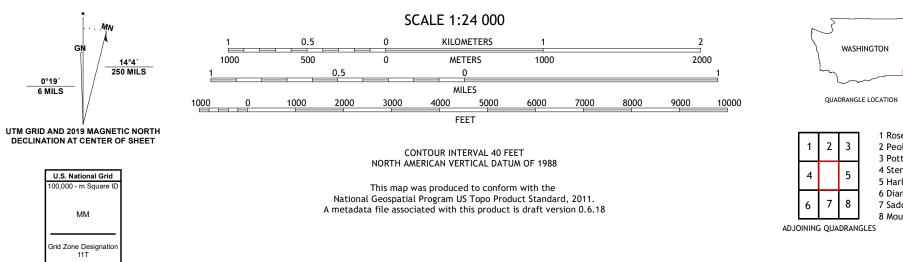
PINKHAM BUTTE QUADRANGLE WASHINGTON 7.5-MINUTE SERIES






Produced by the United States Geological Survey North American Datum of 1983 (NAD83) World Geodetic System of 1984 (WGS84). Projection and 1 000-meter grid:Universal Transverse Mercator, Zone 11T This map is not a legal document. Boundaries may be generalized for this map scale. Private lands within government reservations may not be shown. Obtain permission before entering private lands.

magery	NAIP, July 2015 - November 2015
Roads	U.S. Census Bureau, 2016
Roads within US Forest Service	Lands Data
w	ith limited Forest Service updates, 2013
Names	GNIS, 1979 - 2019
HydrographyNatio	nal Hydrography Dataset, 1899 - 2019
Contours	National Elevation Dataset, 2000 - 2019
BoundariesMultiple sources;	see metadata file 2017 - 2018
Public Land Survey System	BLM, 2019
WetlandsFWS National	Wetlands Inventory 1981





1 Rose Springs

3 Potter Hill 4 Stentz Spring

5 Harlow Ridge

6 Diamond Peak 7 Saddle Butte

8 Mountain View

2 Peola