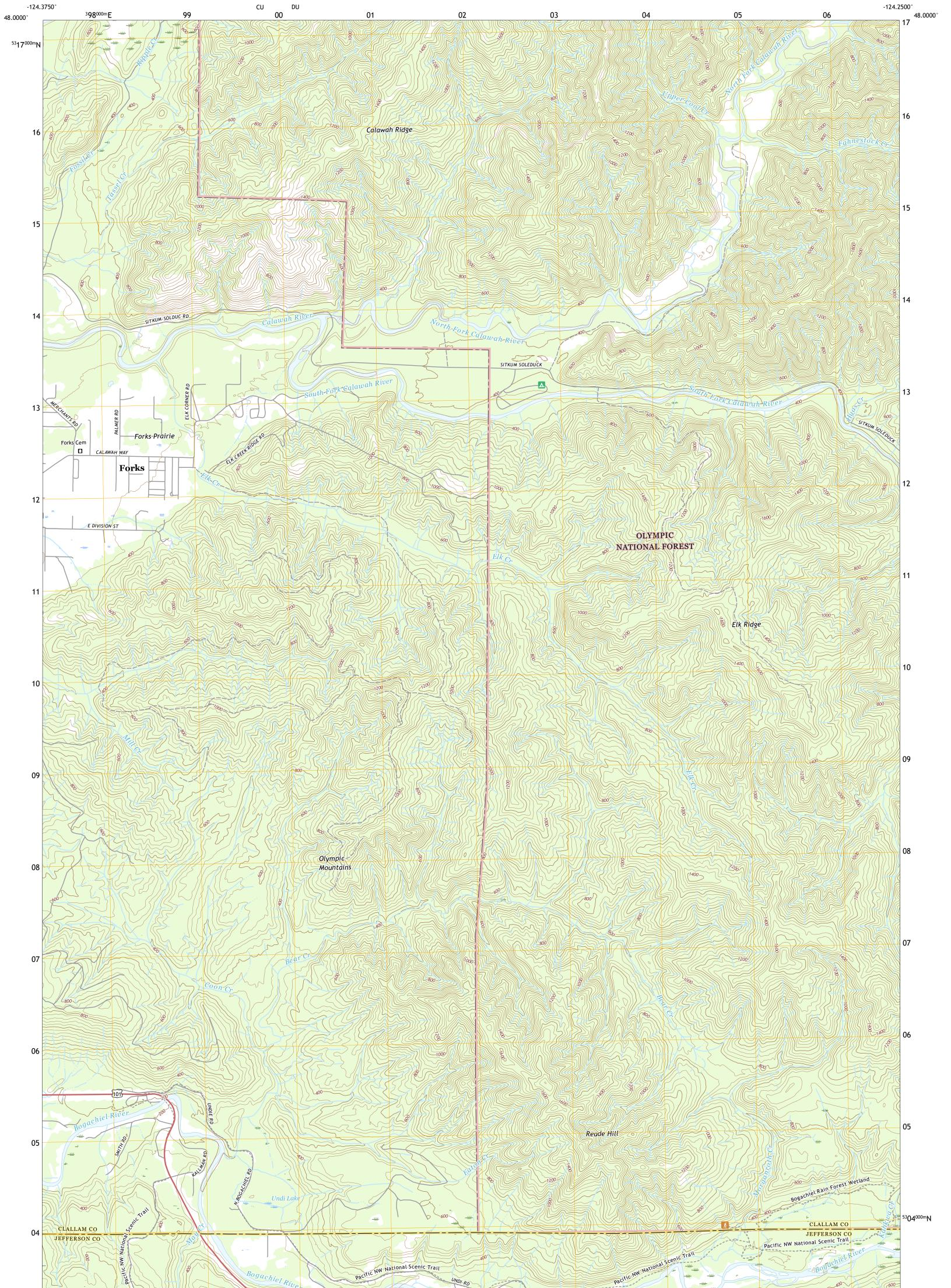





ULST SPACE

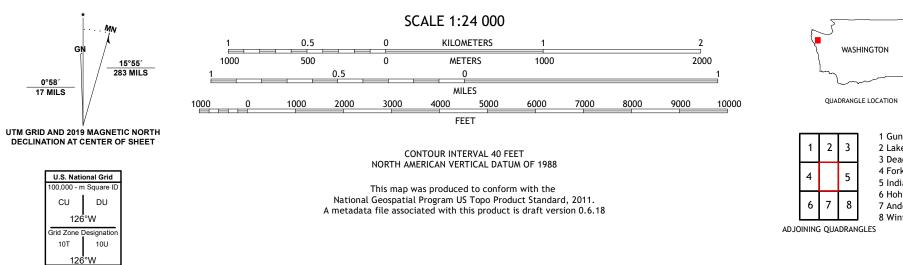
READE HILL QUADRANGLE WASHINGTON 7.5-MINUTE SERIES

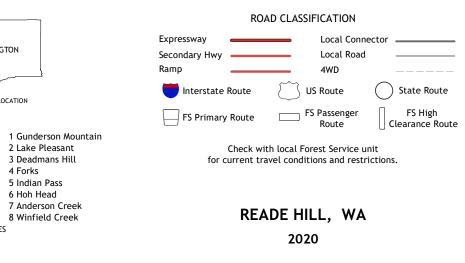




Produced by the United States Geological Survey North American Datum of 1983 (NAD83) World Geodetic System of 1984 (WGS84). Projection and 1 000-meter grid:Universal Transverse Mercator, Zone 10T This map is not a legal document. Boundaries may be generalized for this map scale. Private lands within government reservations may not be shown. Obtain permission before entering private lands.

magery	NAIP, August 2015 - November	2015
Roads	U.S. Census Bureau,	2016
Roads within US Forest Service	LandsFSTopo	Data
w	vith limited Forest Service updates,	2013
Names	GNIS, 1979 - 1	2019
HydrographyNatic	nal Hydrography Dataset, 1899 -	2019
Contours	National Elevation Dataset,	2020
BoundariesMultiple sources;	see metadata file 2017 -	2018
Public Land Survey System	BLM,	2019
WetlandsFWS National	Wetlands Inventory	1981





WASHINGTON

5

4 Forks

5 Indian Pass

6 Hoh Head

NSN. 7643016402459