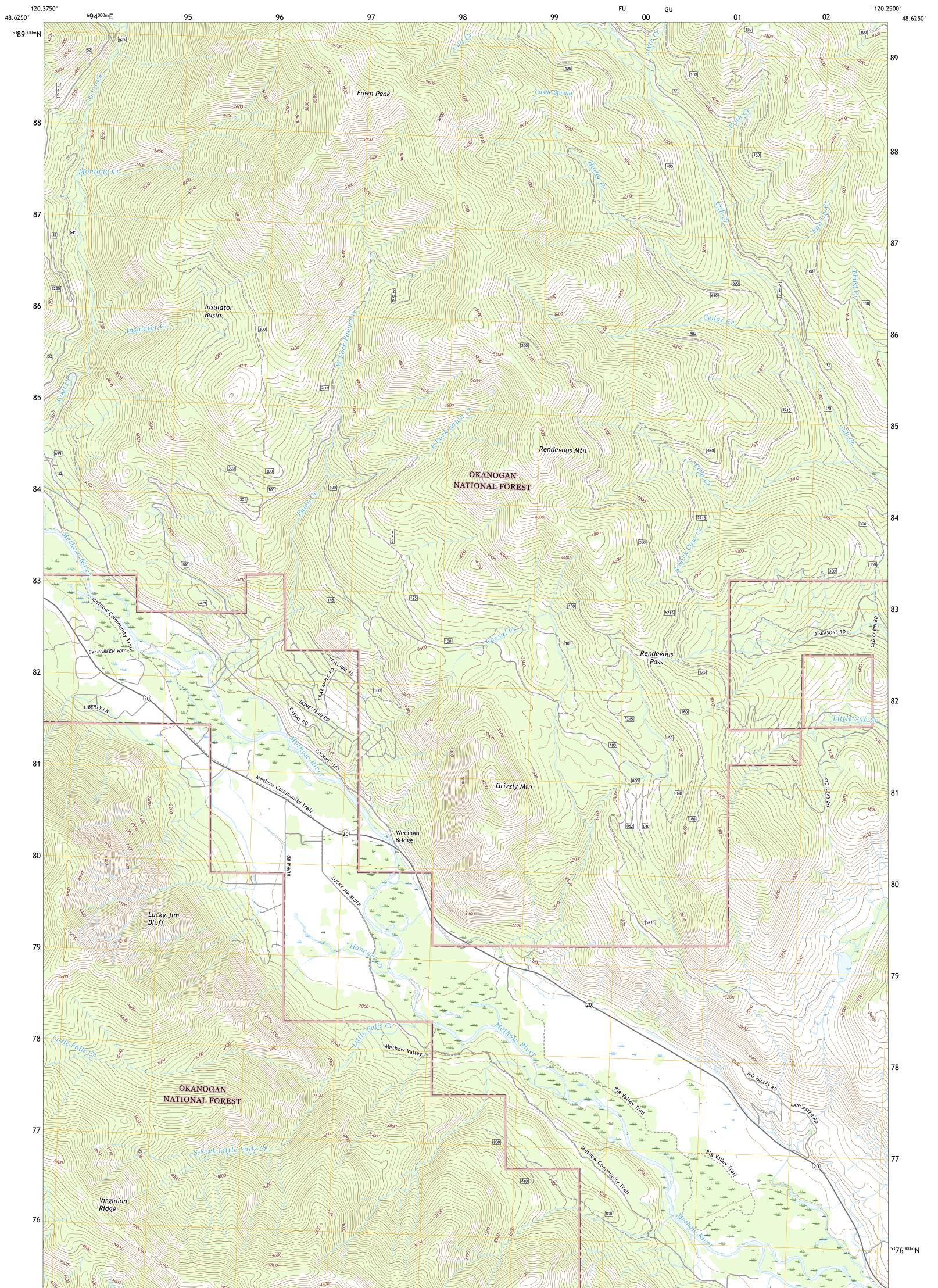


U.S. DEPARTMENT OF THE INTERIOR U.S. GEOLOGICAL SURVEY



ULST SPACE

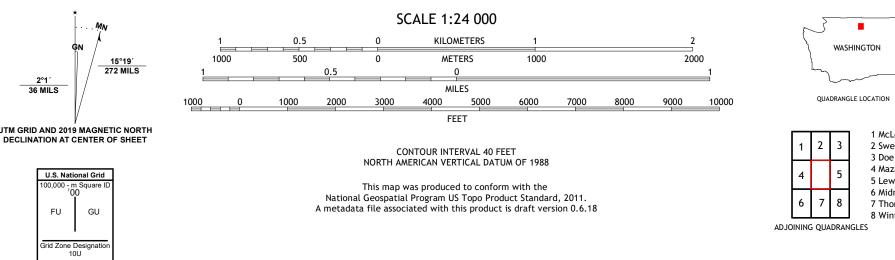
RENDEVOUS MOUNTAIN QUADRANGLE WASHINGTON - OKANOGAN COUNTY 7.5-MINUTE SERIES

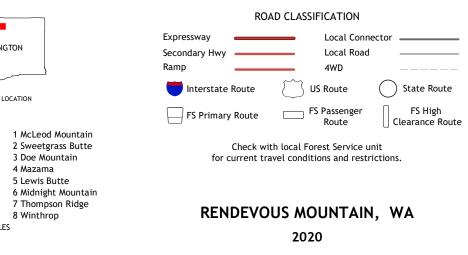




Produced by the United States Geological Survey North American Datum of 1983 (NAD83) World Geodetic System of 1984 (WGS84). Projection and 1 000-meter grid:Universal Transverse Mercator, Zone 10U This map is not a legal document. Boundaries may be generalized for this map scale. Private lands within government reservations may not be shown. Obtain permission before entering private lands.

Imagery	NAIP, September 2015 - January 2016					
Roads	U.S.	Census	Bureau,	2016	UTI	
Roads within US Forest Service	ce Lands.		FSTopo	Data	DE	
	with limite	ed Forest Se	rvice updates	, 2013		
Names			.GNIS, 1979	- 2011		
HydrographyNati	ional Hydro	graphy Data	set, 1899 -	2020		
Contours	National	Elevation	Dataset,	1999		
BoundariesMultiple source	es; see	metadat	a file	2019		
Public Land Survey System			BLM,	2019		
WetlandsFWS National	Wetlands	Inventory	1983 -	1984		





3 Doe Mountain 4 Mazama

5 Lewis Butte

