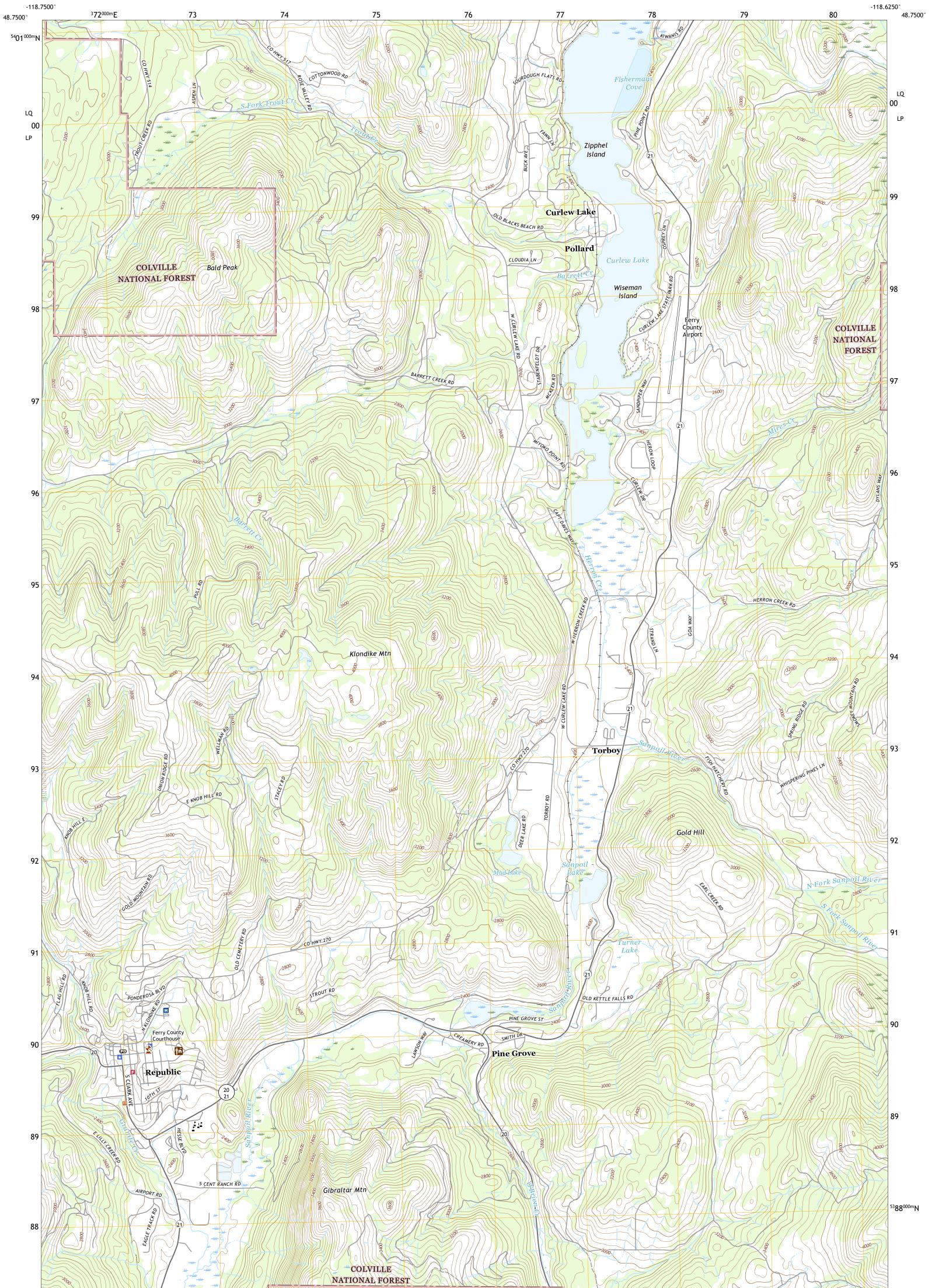





ULST SPACE

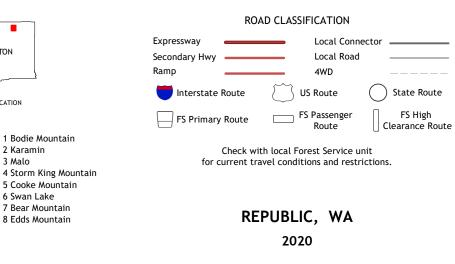
REPUBLIC QUADRANGLE WASHINGTON - FERRY COUNTY 7.5-MINUTE SERIES





Produced by the United States Geological Survey North American Datum of 1983 (NAD83) World Geodetic System of 1984 (WGS84). Projection and 1 000-meter grid:Universal Transverse Mercator, Zone 11U This map is not a legal document. Boundaries may be generalized for this map scale. Private lands within government reservations may not be shown. Obtain permission before entering private lands.





1 Bodie Mountain

5 Cooke Mountain

2 Karamin

6 Swan Lake

7 Bear Mountain 8 Edds Mountain

3 Malo

## NSN. 76430164024K37641