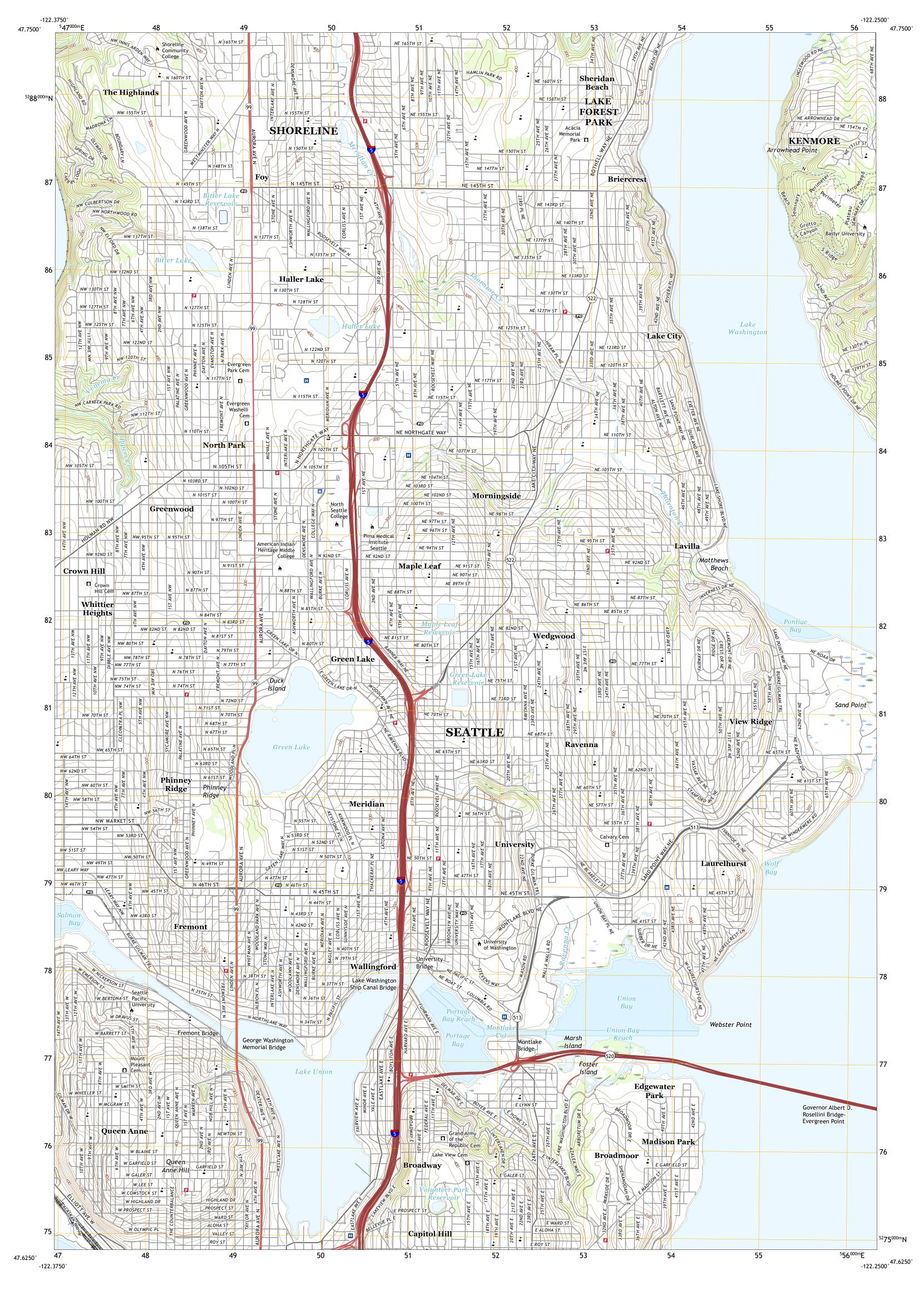
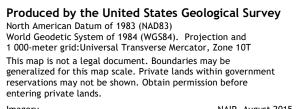

7.5-MINUTE SERIES



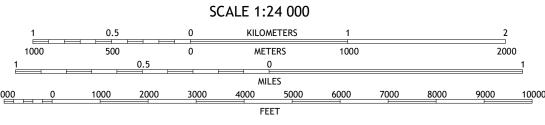


...NAIP, August 2015 - November 2015 Imagery... U.S. Census Bureau, 2016 - 2018GNIS, 1979 - 2019 Names.... Hydrography..... ..National Hydrography Dataset, 2006 - 2019Mational Elevation Dataset, 1999 - 2018Multiple sources; see metadata file 2017 - 2018 Survey System.....BLM, 2019 Contours...... Boundaries.....



ET

Grid Zone Designat







ADJOINING QUADRANGLES

2 Edmonds East

4 Shilshole Bay

6 Duwamish Head

7 Seattle South

8 Mercer Island

3 Bothell

5 Kirkland





