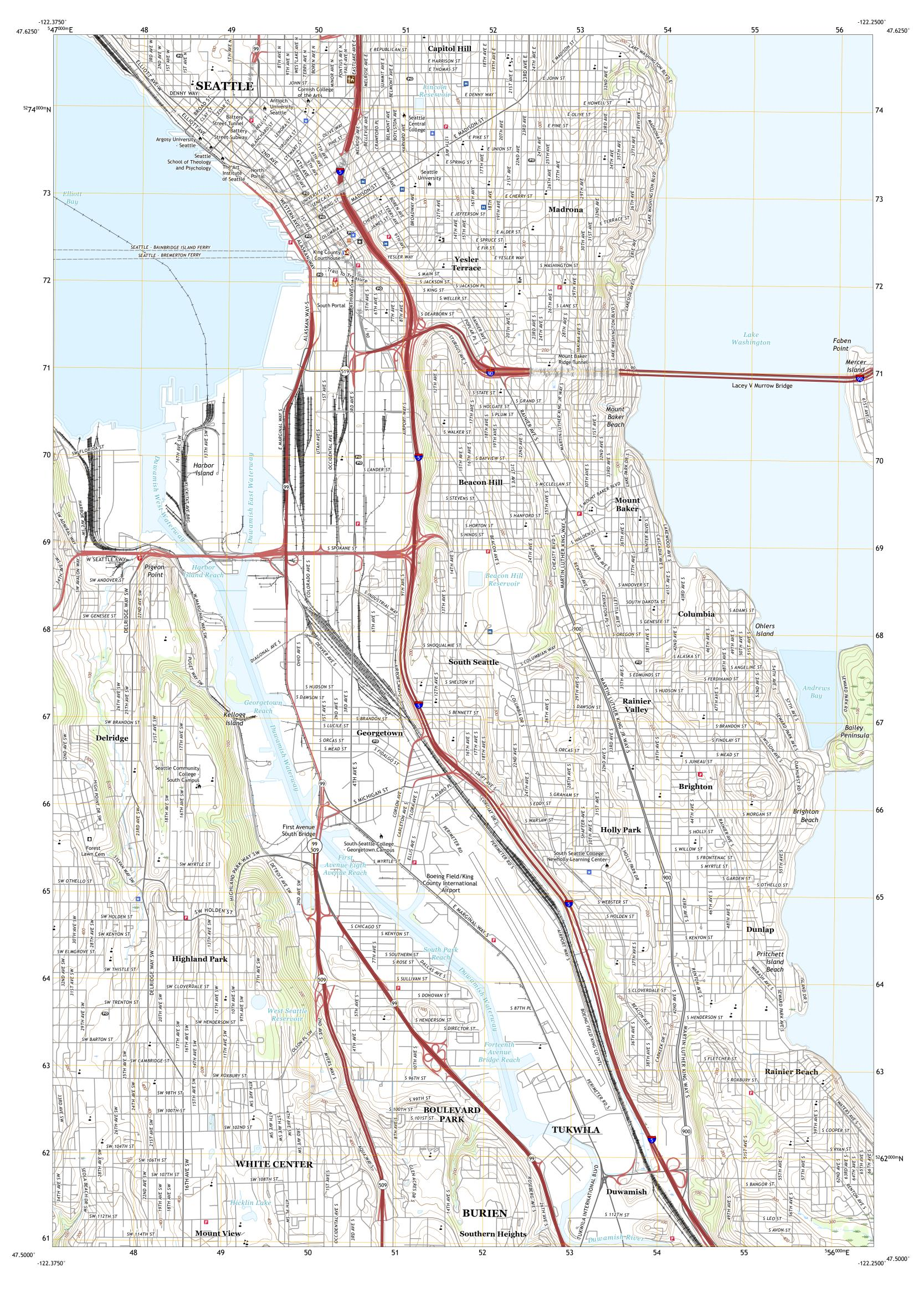

7.5-MINUTE SERIES

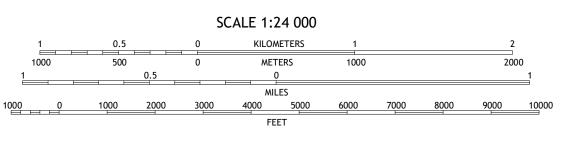


Produced by the United States Geological Survey North American Datum of 1983 (NAD83) World Geodetic System of 1984 (WGS84). Projection and 1 000-meter grid:Universal Transverse Mercator, Zone 10T This map is not a legal document. Boundaries may be generalized for this map scale. Private lands within government reservations may not be shown. Obtain permission before entering private lands. ..NAIP, August 2015 - November 2015 Imagery... U.S. Census Bureau, 2016 - 2018GNIS, 1979 - 2019 Roads.. Names.... Hydrography..... ..National Hydrography Dataset, 2004 - 2019 Contours..... Boundaries.....National Elevation Dataset, 1999Multiple sources; see metadata file 2017 - 2018 Survey System.....BLM, 2019



ET

Grid Zone Designat





ADJOINING QUADRANGLES

4 Duwamish Head

5 Mercer Island

6 Vashon

8 Renton

7 Des Moines



