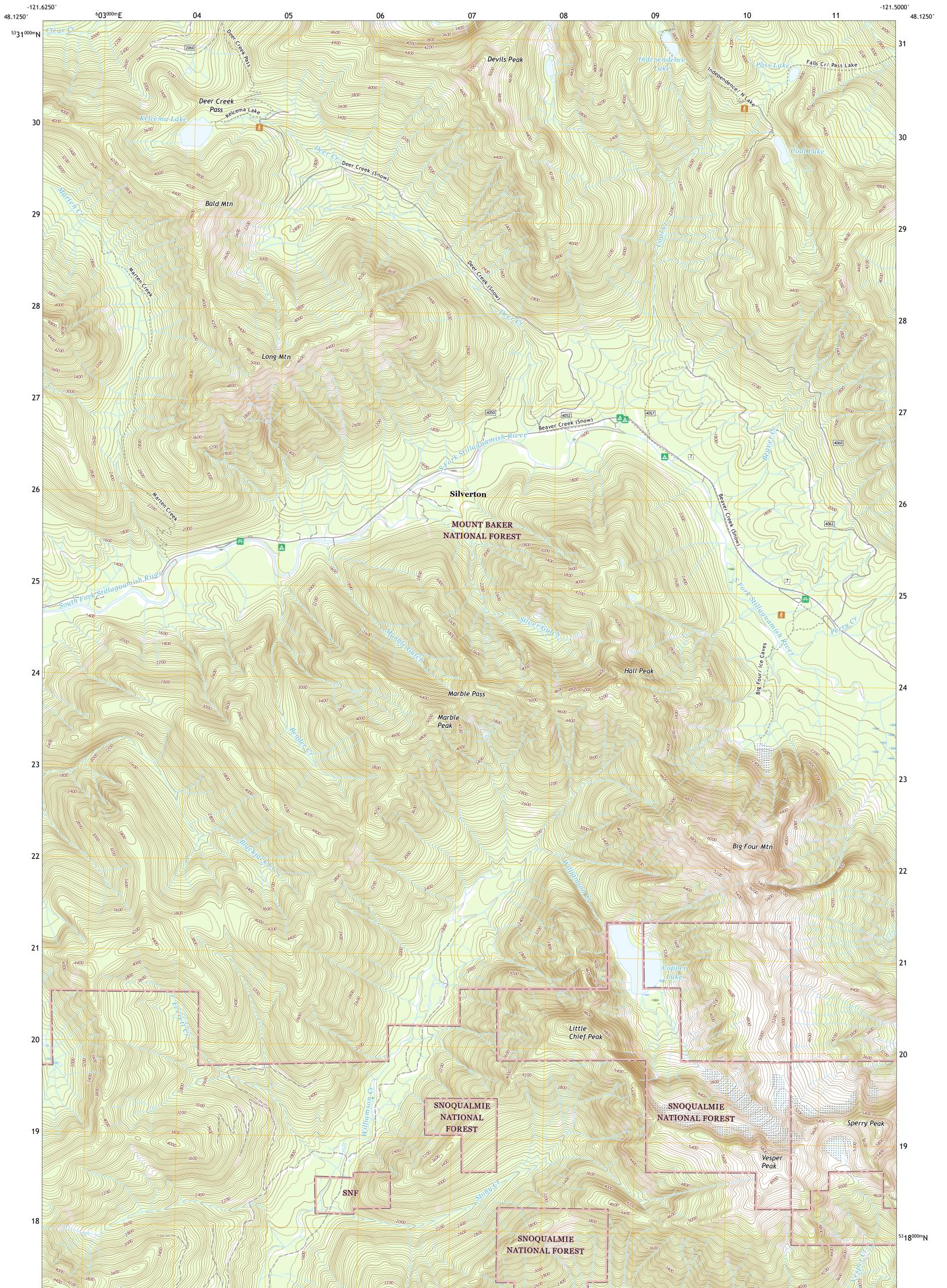




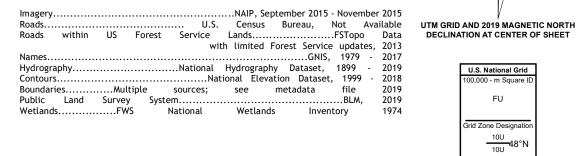
ULST SPACE

SILVERTON QUADRANGLE WASHINGTON - SNOHOMISH COUNTY 7.5-MINUTE SERIES




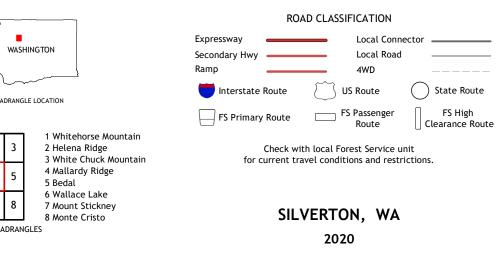


Produced by the United States Geological Survey North American Datum of 1983 (NAD83) World Geodetic System of 1984 (WGS84). Projection and 1 000-meter grid:Universal Transverse Mercator, Zone 10U\10T This map is not a legal document. Boundaries may be generalized for this map scale. Private lands within government reservations may not be shown. Obtain permission before entering private lands.



1°4′ 19 MILS





5

NSN. 7 6 4 3 0 1 6 4 0 2 5 6 1 NGA REF NO. US GS X 2 4 K 4 1 4 2 1