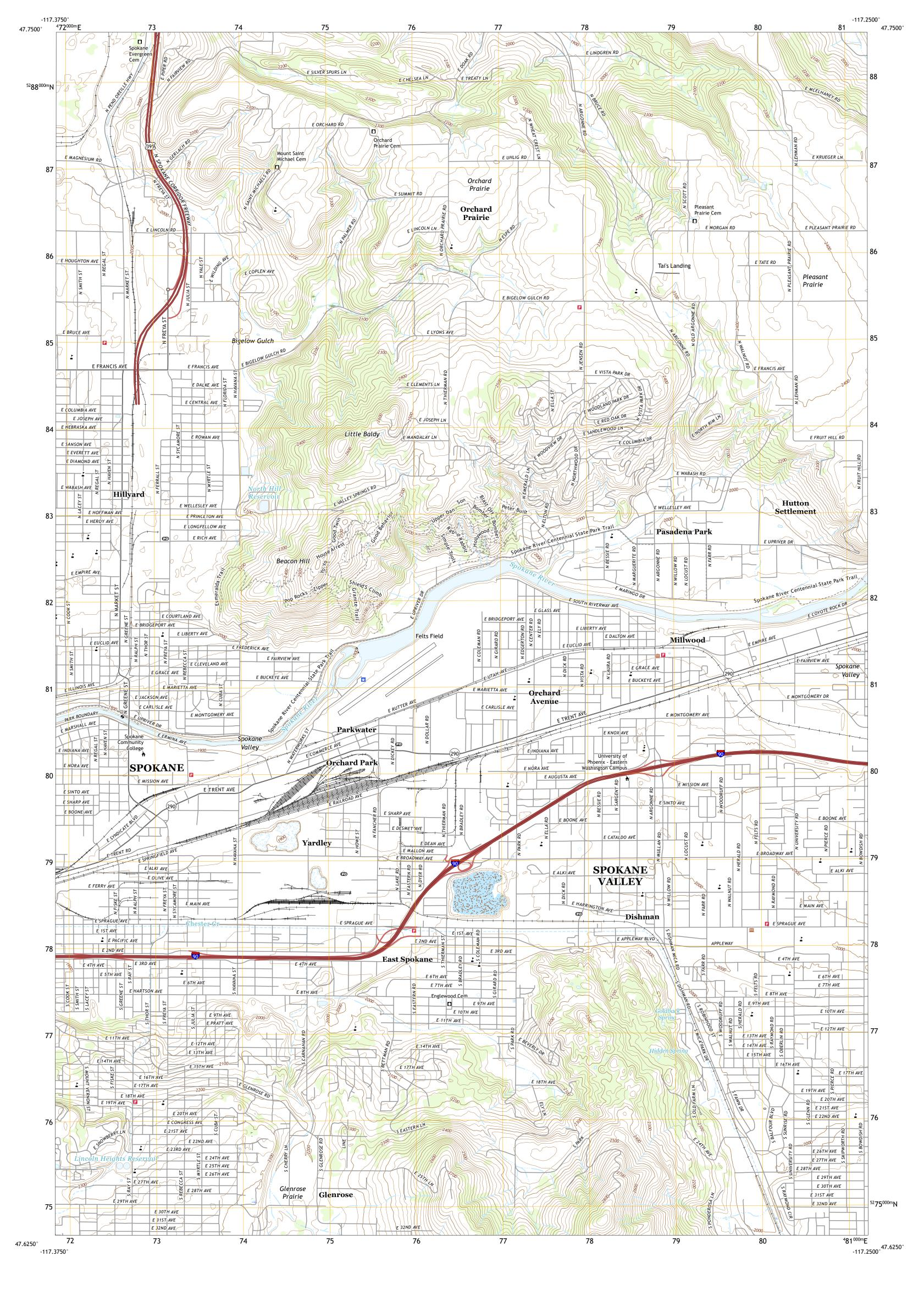


7.5-MINUTE SERIES



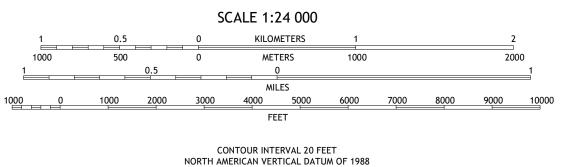


National

Wetlands



Grid Zone Designat



This map was produced to conform with the

National Geospatial Program US Topo Product Standard, 2011.

A metadata file associated with this product is draft version 0.6.18



ADJOINING QUADRANGLES

4 Spokane NW 5 Greenacres

6 Spokane SW

7 Spokane SE

8 Freeman

