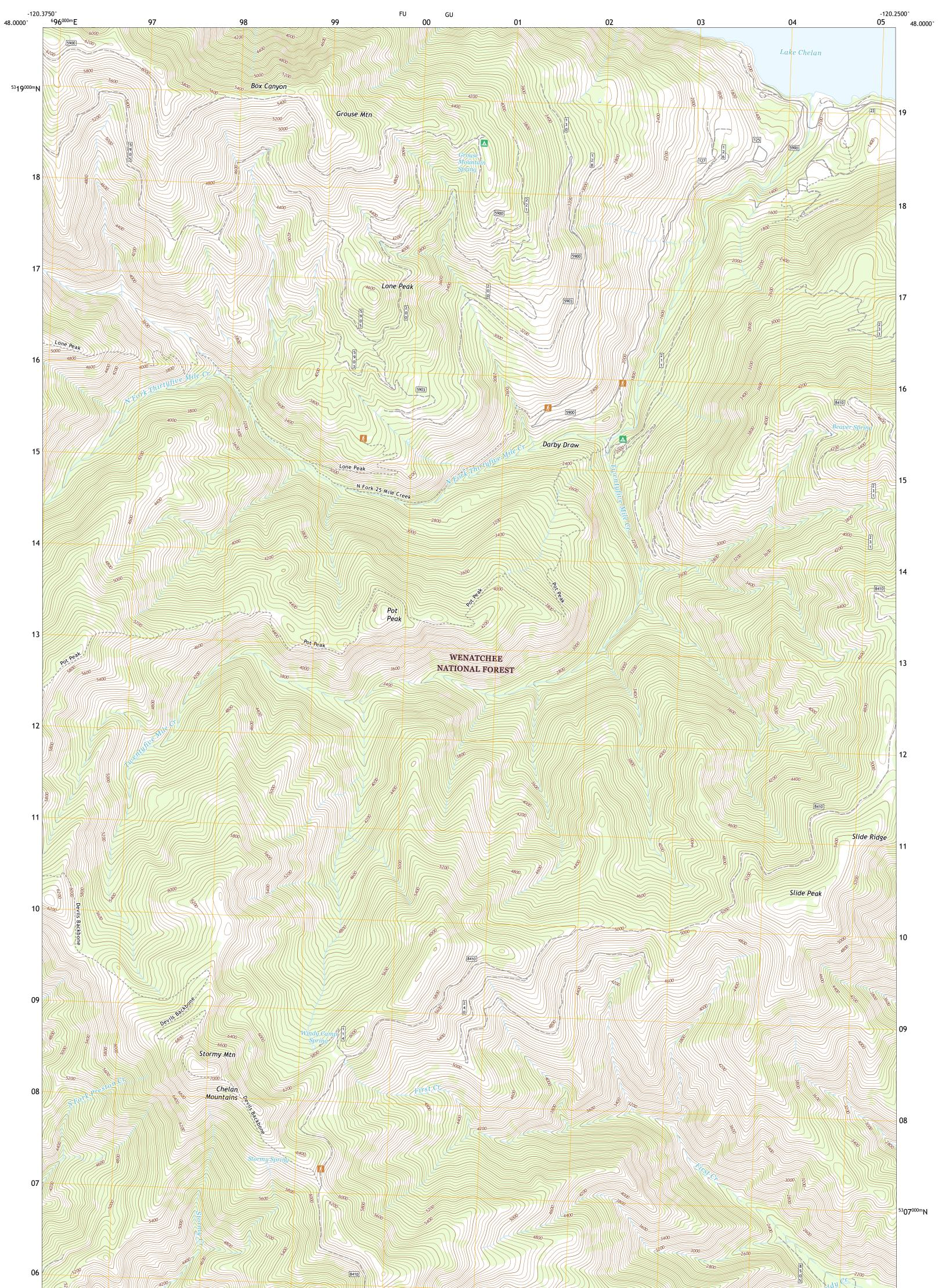
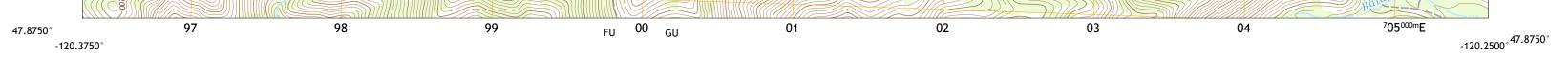


The National Map US Topo




STORMY MOUNTAIN QUADRANGLE WASHINGTON - CHELAN COUNTY 7.5-MINUTE SERIES

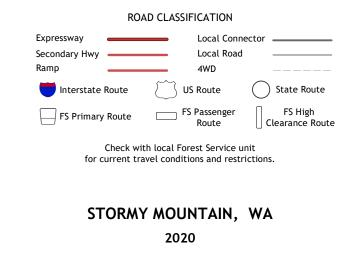




Produced by the United States Geological Survey North American Datum of 1983 (NAD83) World Geodetic System of 1984 (WGS84). Projection and 1 000-meter grid:Universal Transverse Mercator, Zone 10T This map is not a legal document. Boundaries may be generalized for this map scale. Private lands within government reservations may not be shown. Obtain permission before entering private lands.

.....NAIP, July 2015 - November 2015 Imagery.... Roads.....





1 Big Goat Mountain 2 South Navarre Peak

3 Oss Peak 4 Brief

6 Tyee Mountain

7 Baldy Mountain

5 Manson

8 Winesap

