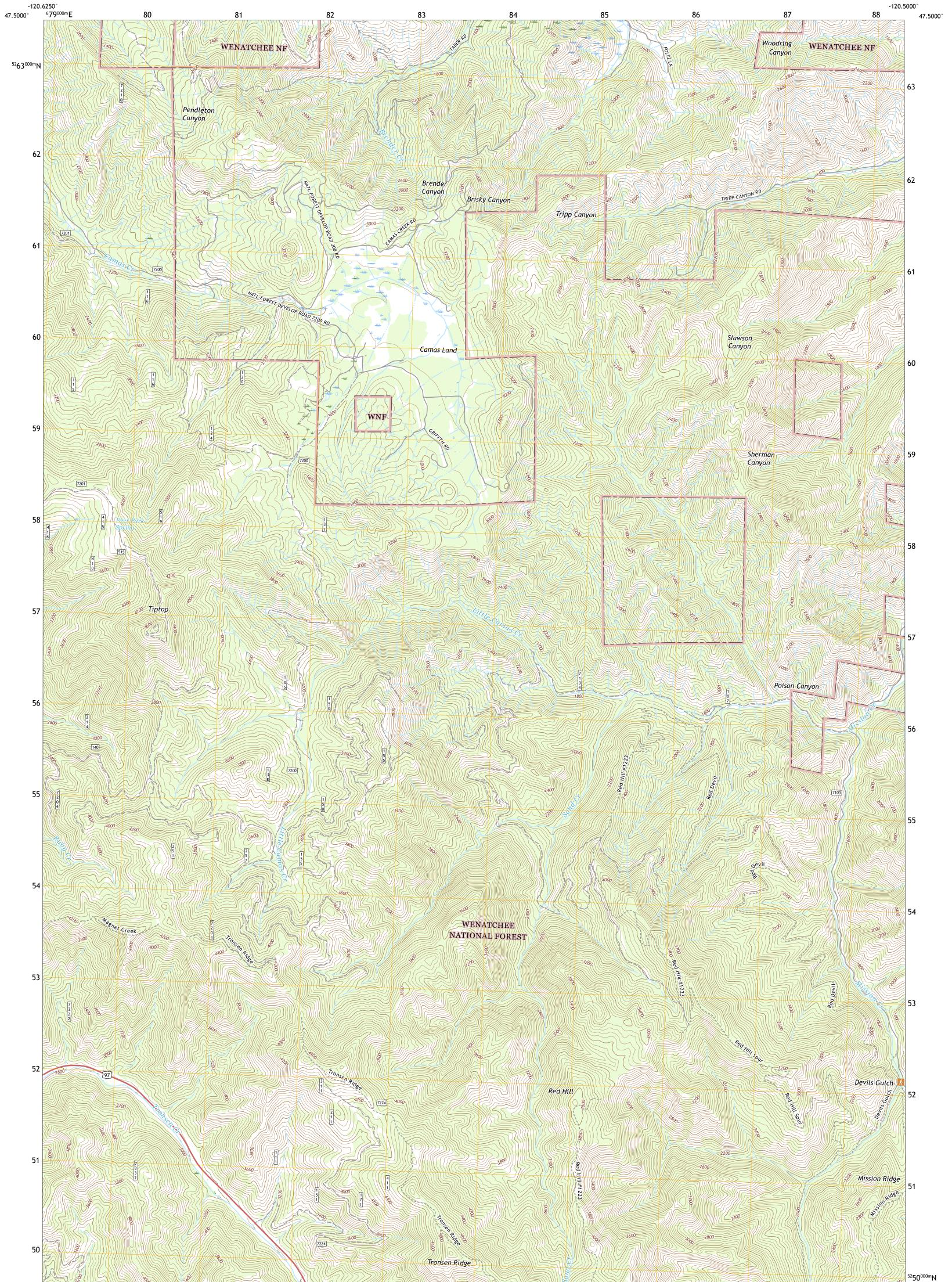
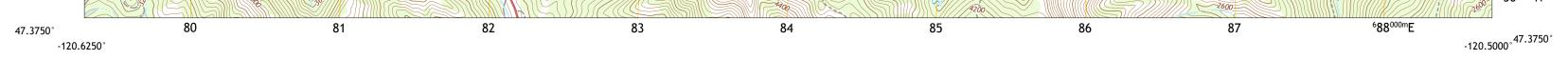




ULST SERVICE


TIPTOP QUADRANGLE WASHINGTON - CHELAN COUNTY 7.5-MINUTE SERIES

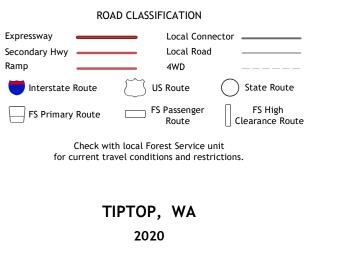




Produced by the United States Geological Survey North American Datum of 1983 (NAD83) World Geodetic System of 1984 (WGS84). Projection and 1 000-meter grid:Universal Transverse Mercator, Zone 10T This map is not a legal document. Boundaries may be generalized for this map scale. Private lands within government reservations may not be shown. Obtain permission before entering private lands.

Imagery	NAIP, July 20	15 - Novembei	2015
Roads	U.S. Census	Bureau,	2016
Roads within US Forest Service	Lands	FSTopo	Data
wit	h limited Forest Ser	vice updates,	2013
Names		GNIS,	1979
HydrographyNatio	onal Hydrography Da	taset, 1899 -	2019
Contours	National Elevatio	n Dataset,	1999
BoundariesMultiple sources;	see metadata fi	le 2017 -	2018
Public Land Survey System		BLM,	2019
WetlandsFWS National	Wetlands	Inventory	1983





1 Leavenworth

2 Peshastin

3 Cashmere 4 Blewett

5 Monitor

6 Liberty 7 Blewett Pass

8 Mission Peak

