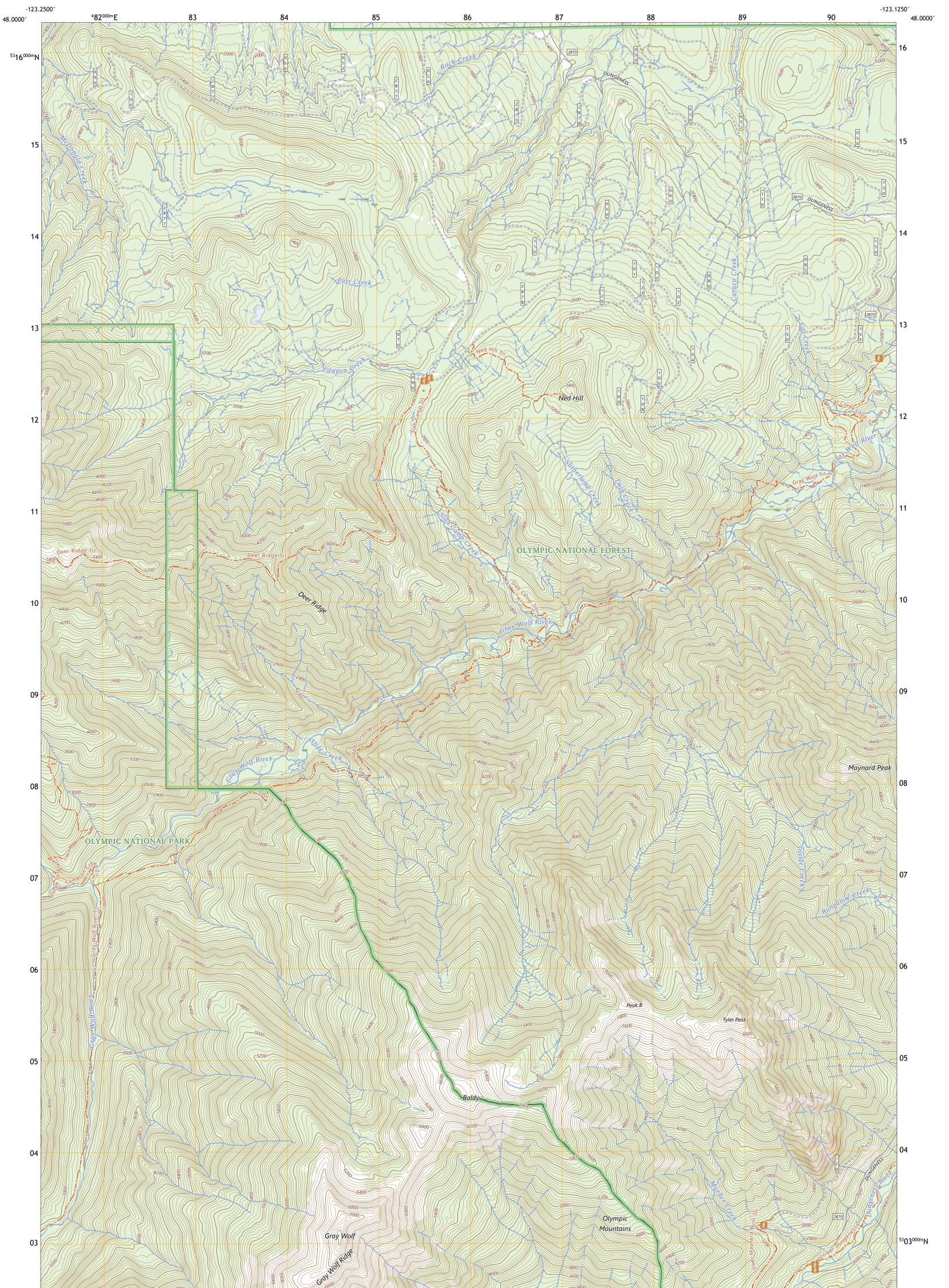



The National Map US Topo

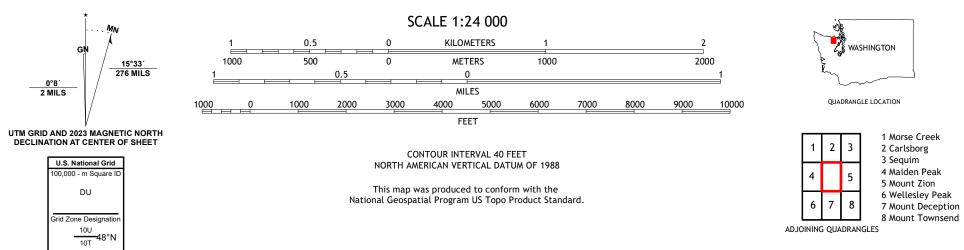
USSEST SEPARCE USSEST

TYLER PEAK QUADRANGLE WASHINGTON - CLALLAM COUNTY 7.5-MINUTE SERIES





Produced by the United States Geological Survey North American Datum of 1983 (NAD83) World Geodetic System of 1984 (WGS84). Projection and 1 000-meter grid:Universal Transverse Mercator, Zone 10T This map is not a legal document. Boundaries may be generalized for this map scale. Private lands within government reservations may not be shown. Obtain permission before entering private lands.



ROAD CLASSIFICATION Expressway Local Connector Local Road Secondary Hwy Ramp 4WD US Route State Route 🛑 Interstate Route FS Passenger FS High Clearance Route FS Primary Route

Check with local Forest Service unit for current travel conditions and restrictions.

TYLER PEAK, WA

2023

Route

