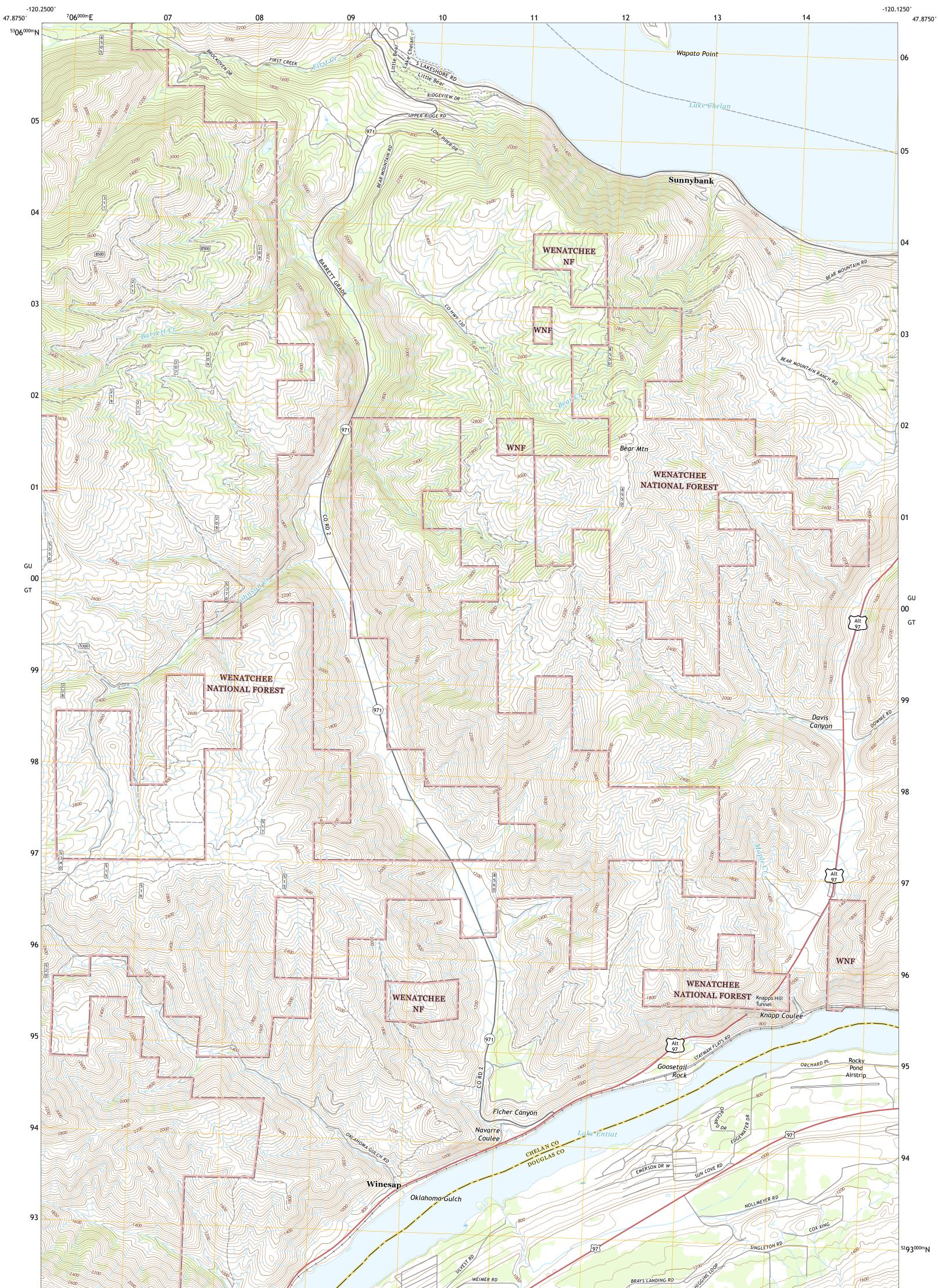


The National Map US Topo




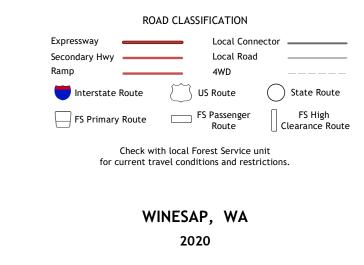
WINESAP QUADRANGLE WASHINGTON 7.5-MINUTE SERIES





Produced by the United States Geological Survey North American Datum of 1983 (NAD83) World Geodetic System of 1984 (WGS84). Projection and 1 000-meter grid:Universal Transverse Mercator, Zone 10T This map is not a legal document. Boundaries may be generalized for this map scale. Private lands within government reservations may not be shown. Obtain permission before entering private lands.





1 Stormy Mountain

3 Cooper Ridge 4 Baldy Mountain

2 Manson

5 Chelan

7 Entiat

6 Ardenvoir

8 Waterville

## NSN. 7 6 4 3 0 1 6 4 0 2 8 4 4 NGA REF NO. US GS X 2 4 K 4 9 4 5 5