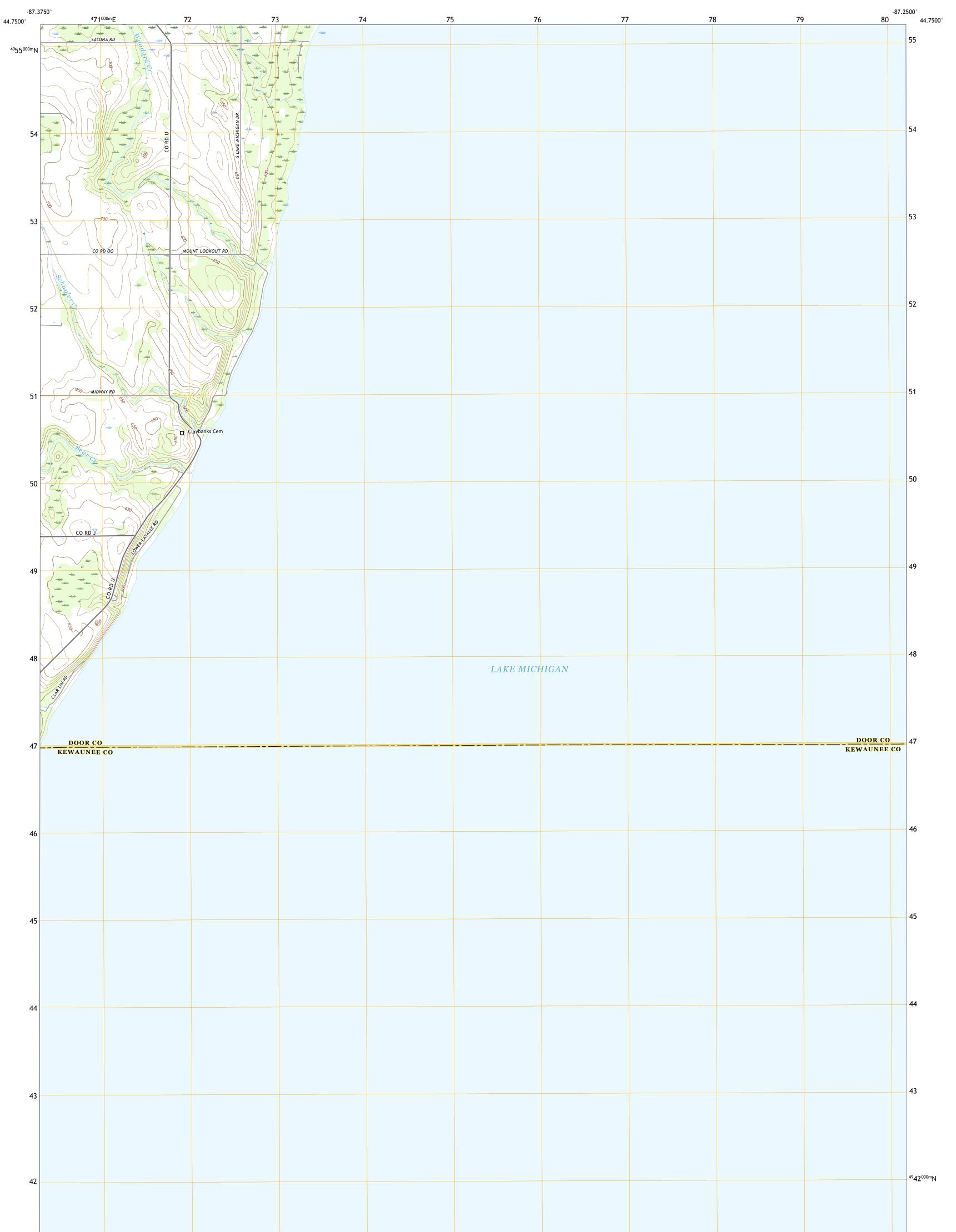
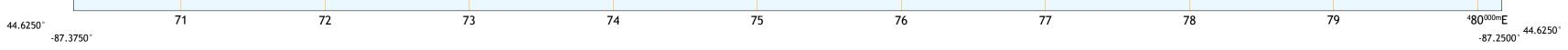




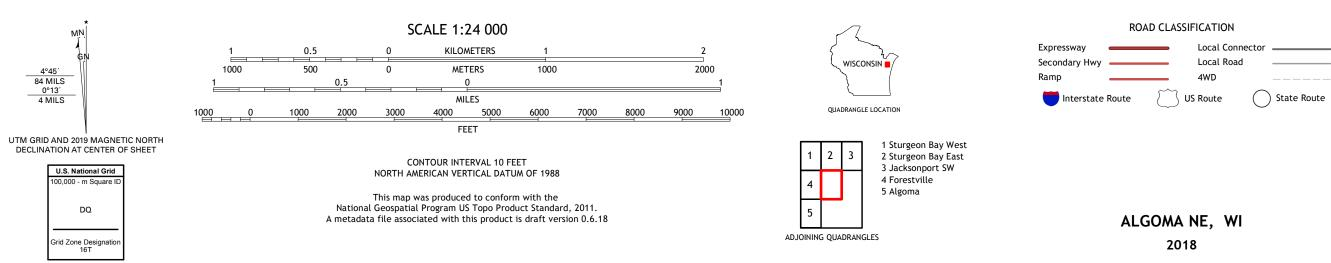
ALGOMA NE QUADRANGLE WISCONSIN 7.5-MINUTE SERIES





Produced by the United States Geological Survey North American Datum of 1983 (NAD83) World Geodetic System of 1984 (WGS84). Projection and 1 000-meter grid:Universal Transverse Mercator, Zone 16T This map is not a legal document. Boundaries may be generalized for this map scale. Private lands within government reservations may not be shown. Obtain permission before entering private lands.

Imagery......NAIP, September 2017 - November 2017Roads......U.S.CensusNames.......GNIS, 1980 - 2018Hydrography......NationalHydrographyDataset, 2006 - 2018Contours......NationalElevationBoundaries.....Multiplesources; seemetadatafile20172018Wetlands.....FWSNationalWetlandsInventory2009



NSN. 7643016402877 NGA REF NO. USGSX24K537