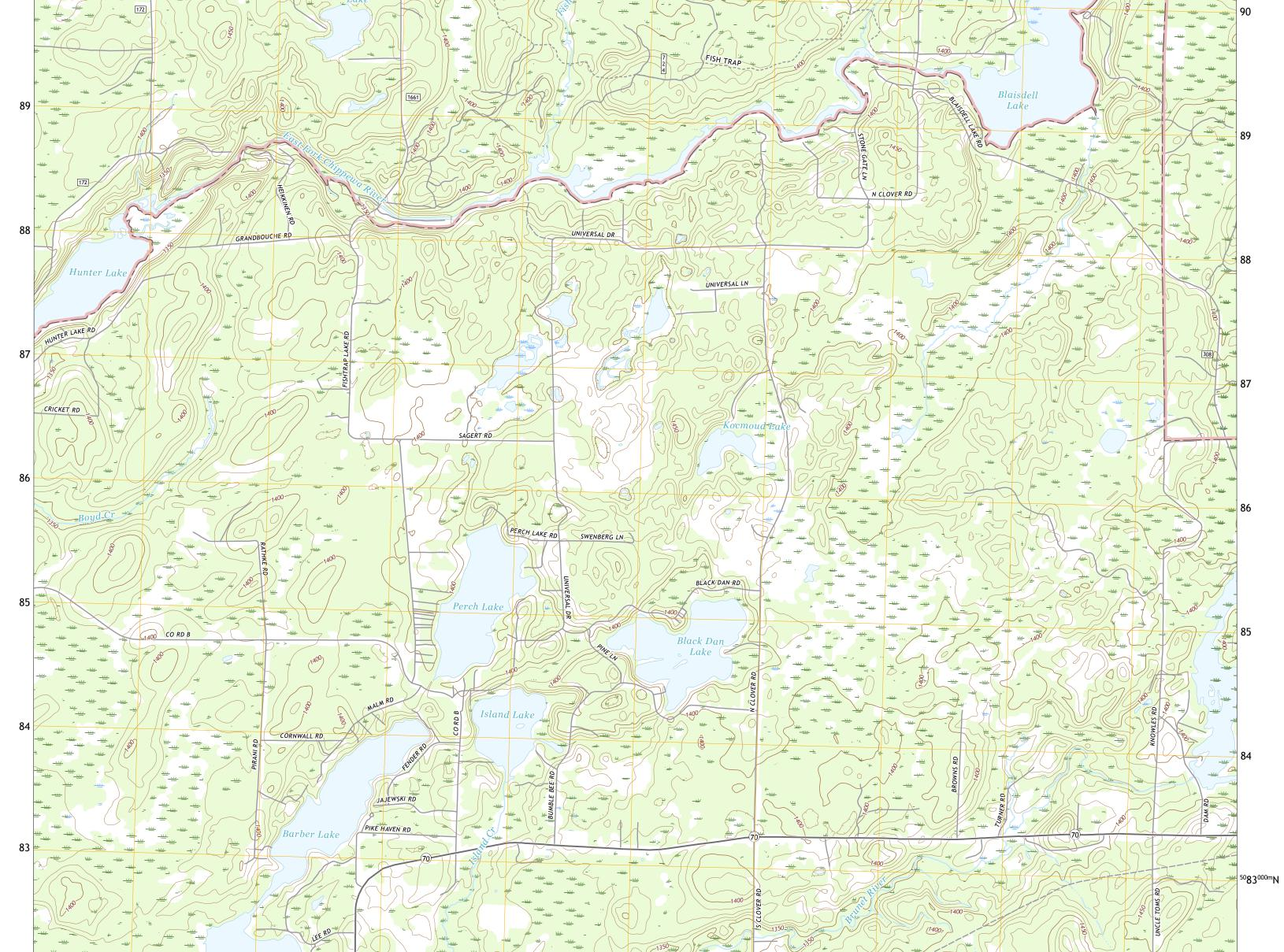
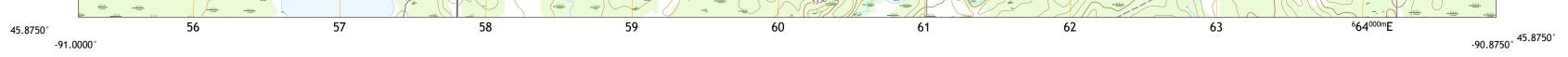


³⁰⁸






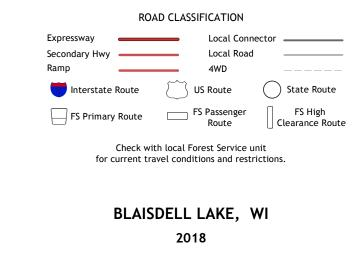
Produced by the United States Geological Survey North American Datum of 1983 (NAD83) World Geodetic System of 1984 (WGS84). Projection and 1 000-meter grid:Universal Transverse Mercator, Zone 15T This map is not a legal document. Boundaries may be generalized for this map scale. Private lands within government reservations may not be shown. Obtain permission before entering private lands.

MŅ 1

1°57′ 35 MILS

ĠN





1 Moose Lake 2 Clam Lake SW 3 Clam Lake SE

4 Barker Lake

8 Babbs Island

5 Loretta

6 Winter 7 Lake Winter

NSN. 7 6 4 3 0 1 6 4 0 2 9 7 4 NGA REF NO. US GS X 2 4 K 4 3 1 5