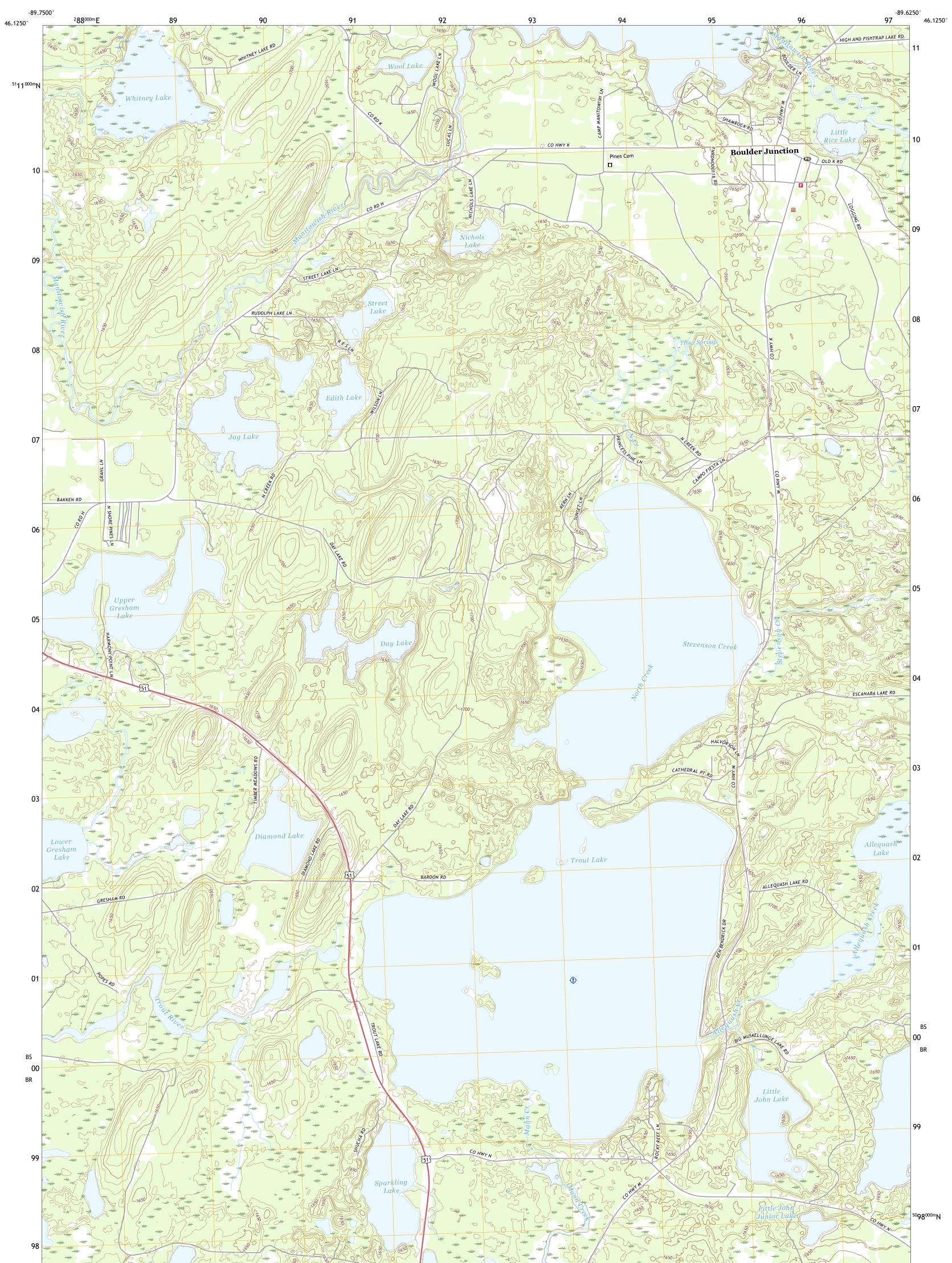


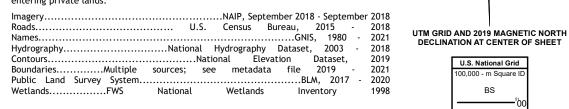


BOULDER JUNCTION QUADRANGLE WISCONSIN - VILAS COUNTY 7.5-MINUTE SERIES





Produced by the United States Geological Survey North American Datum of 1983 (NAD83) World Geodetic System of 1984 (WGS84). Projection and 1 000-meter grid:Universal Transverse Mercator, Zone 16T This map is not a legal document. Boundaries may be generalized for this map scale. Private lands within government reservations may not be shown. Obtain permission before entering private lands.



ΜŅ

U.S. National Grid 100,000 - m Square ID

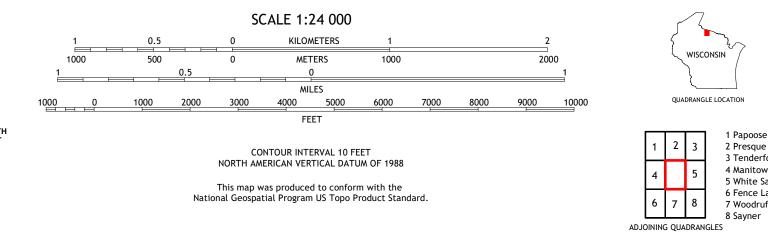
BS

BR

Grid Zone Designatir 16T

2°55′ 52 MILS

1°56′ 34 MILS





2022



