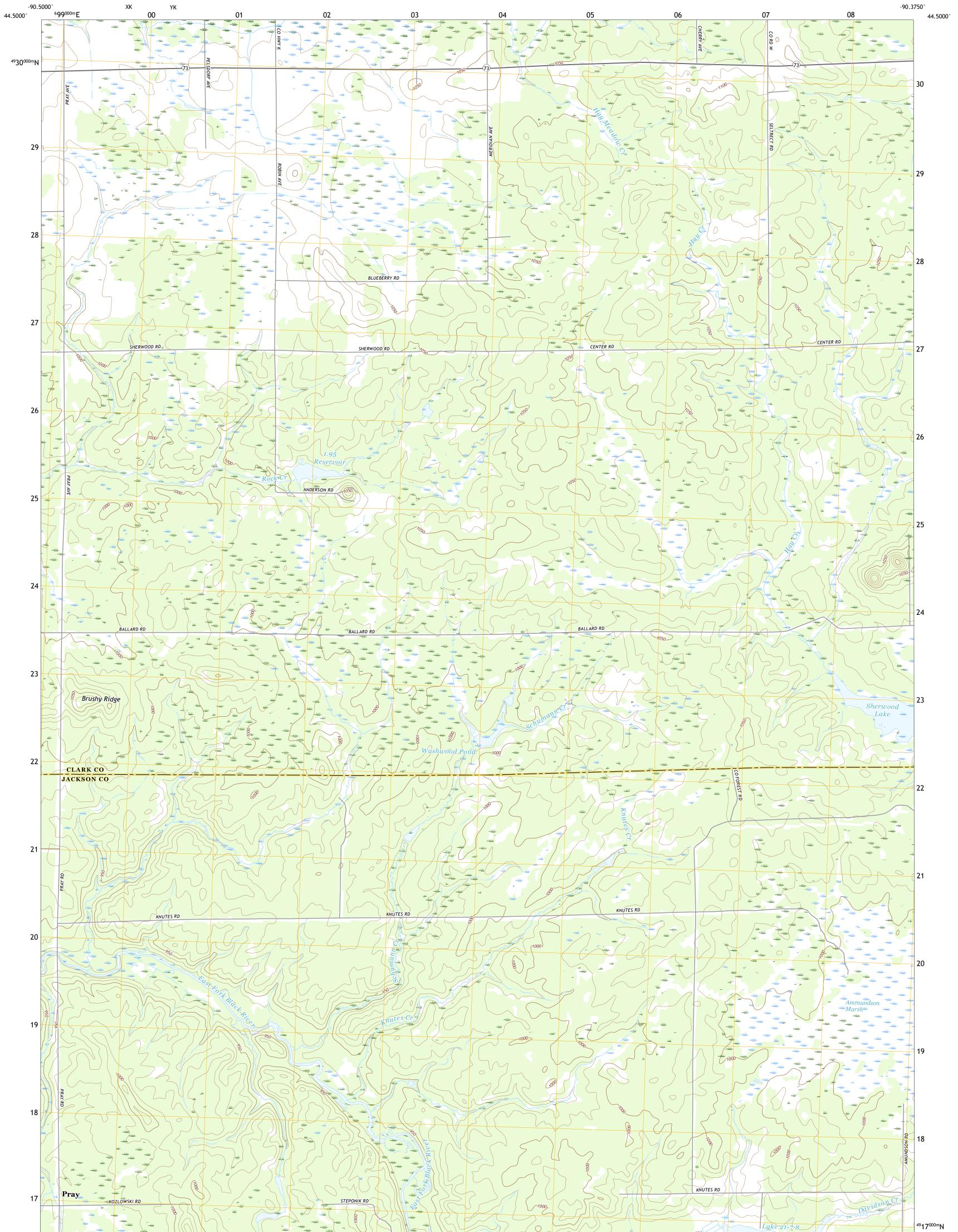



U.S. DEPARTMENT OF THE INTERIOR U.S. GEOLOGICAL SURVEY

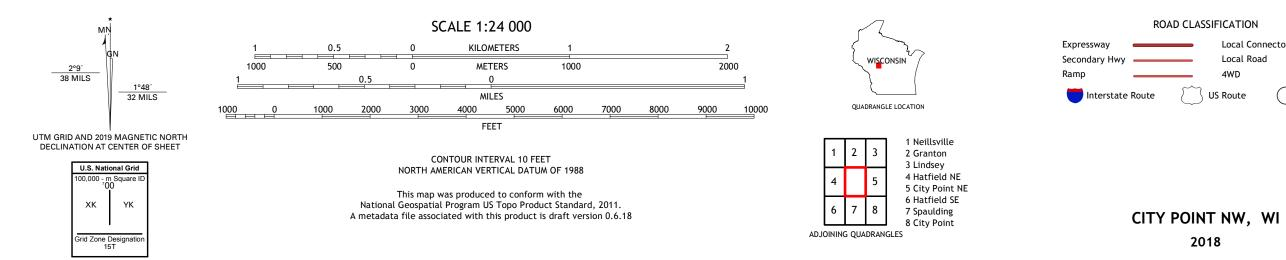


CITY POINT NW QUADRANGLE WISCONSIN 7.5-MINUTE SERIES





Produced by the United States Geological Survey North American Datum of 1983 (NAD83) World Geodetic System of 1984 (WGS84). Projection and 1 000-meter grid:Universal Transverse Mercator, Zone 15T This map is not a legal document. Boundaries may be generalized for this map scale. Private lands within government reservations may not be shown. Obtain permission before entering private lands.



NSN. 7643016403051 NGA REF NO. US GS X 24 K 8834

Local Connector

State Route

Local Road

4WD