



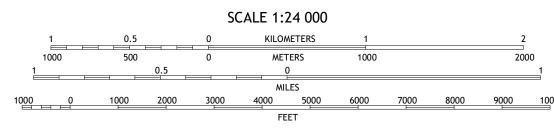
-89.2500°





CN

Grid Zone Designation



CONTOUR INTERVAL 10 FEET NORTH AMERICAN VERTICAL DATUM OF 1988 This map was produced to conform with the National Geospatial Program US Topo Product Standard.



ADJOINING QUADRANGLES

4 Evansville 5 Edgerton 6 Orfordville 7 Footville

8 Janesville West



