


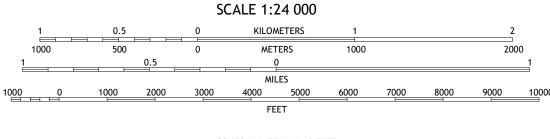
Produced by the United States Geological Survey North American Datum of 1983 (NAD83) World Geodetic System of 1984 (WGS84). Projection and 1 000-meter grid:Universal Transverse Mercator, Zone 16T This map is not a legal document. Boundaries may be generalized for this map scale. Private lands within government reservations may not be shown. Obtain permission before entering private lands.

Imagery.... Roads..... Names.... Public Land Survey System..... National Wetlands




DQ

Grid Zone Designation 16T



A metadata file associated with this product is draft version 0.6.18





ADJOINING QUADRANGLES

4 Oneida South

6 Wrightstown

5 Bellevue

7 Greenleaf

8 Morrison

