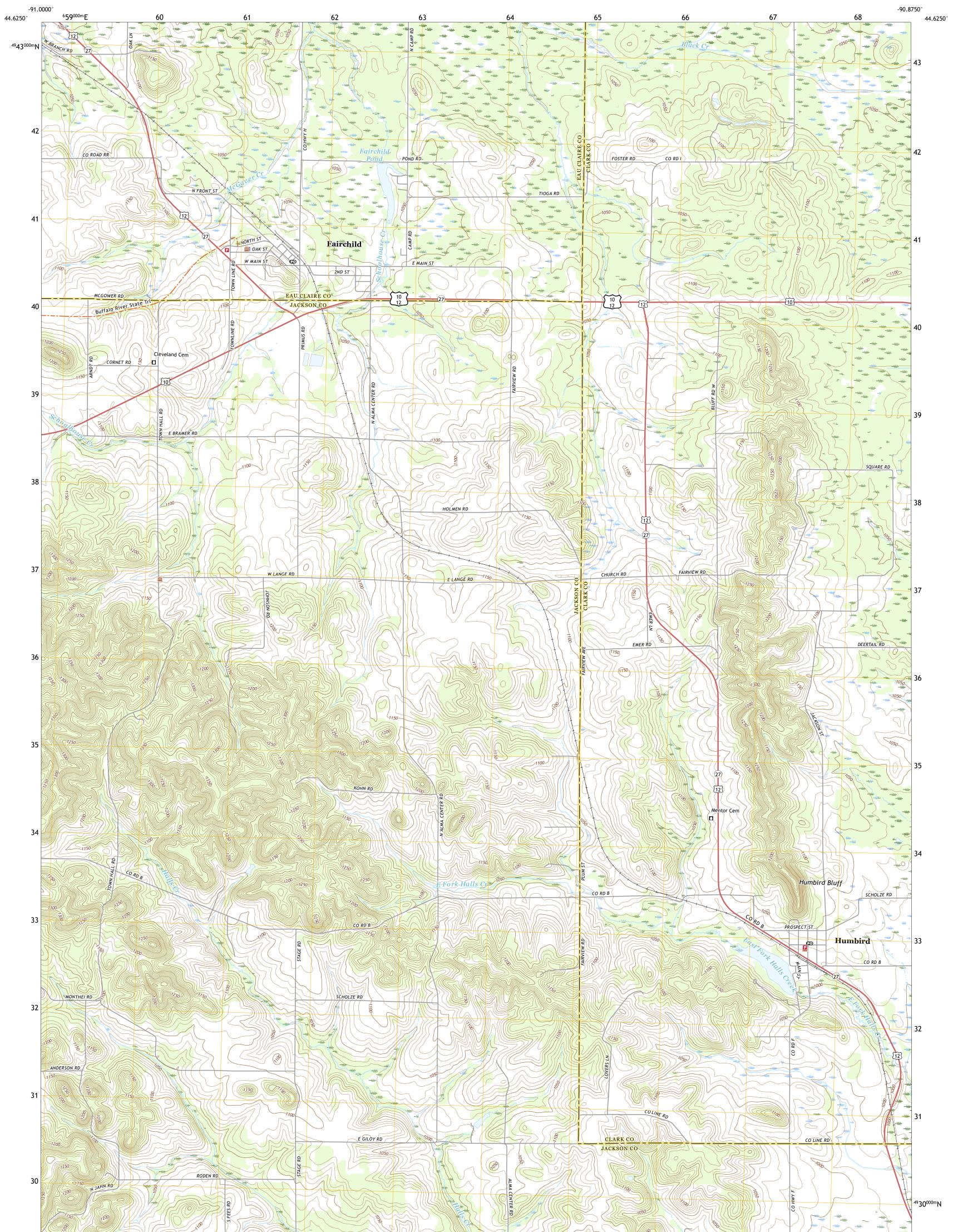
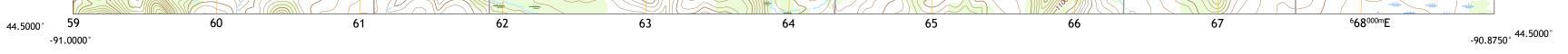




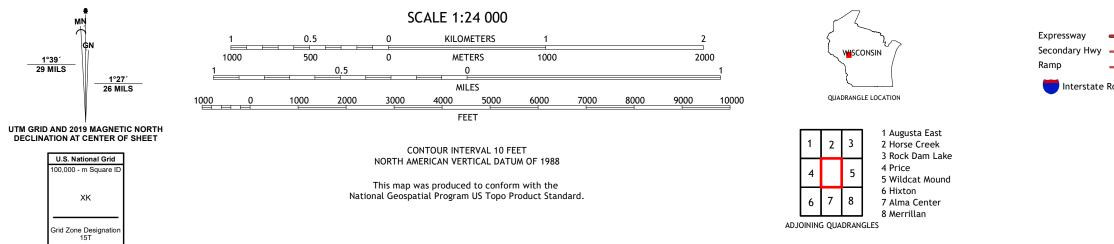
FAIRCHILD QUADRANGLE WISCONSIN 7.5-MINUTE SERIES





Produced by the United States Geological Survey North American Datum of 1983 (NAD83) World Geodetic System of 1984 (WGS84). Projection and 1 000-meter grid:Universal Transverse Mercator, Zone 15T This map is not a legal document. Boundaries may be generalized for this map scale. Private lands within government reservations may not be shown. Obtain permission before entering private lands.

Imagery......NAIP, September 2018 - September 2018 Roads.....U.S. Census Bureau, 2015 - 2018 Names......GNIS, 1980 - 2021 Hydrography......GNIS, 1980 - 2021 Hydrography.....National Hydrography Dataset, 2002 - 2018 Contours.....National Elevation Dataset, 1998 Boundaries.....Multiple sources; see metadata file 2019 - 2021 Public Land Survey System......BLM, 2020 Wetlands.....BWS National Wetlands Inventory 1996 - 2014





FAIRCHILD, WI

2022

