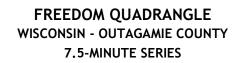
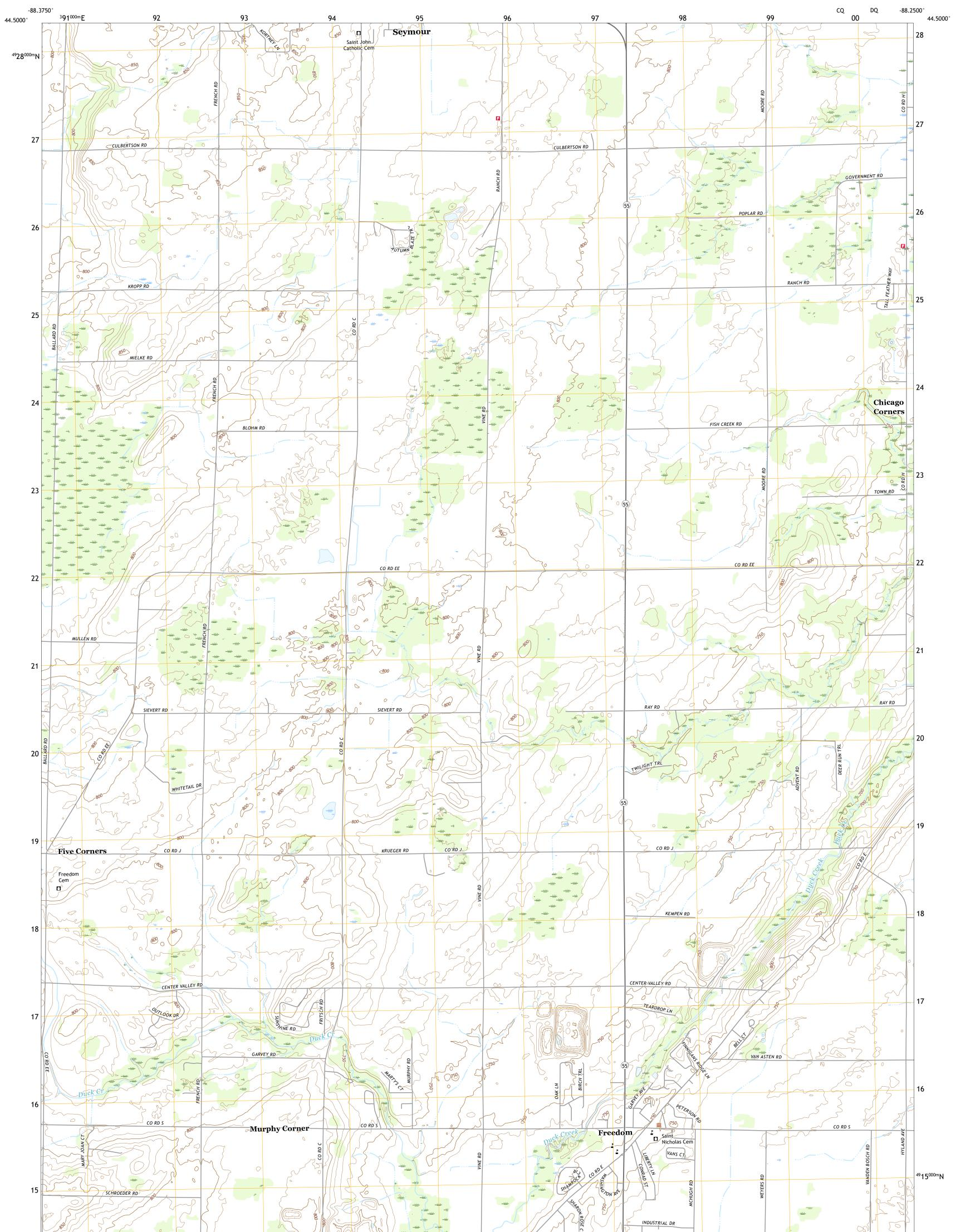



U.S. GEOLOGICAL SURVEY







Produced by the United States Geological Survey North American Datum of 1983 (NAD83) World Geodetic System of 1984 (WGS84). Projection and 1 000-meter grid:Universal Transverse Mercator, Zone 16T This map is not a legal document. Boundaries may be generalized for this map scale. Private lands within government reservations may not be shown. Obtain permission before entering private lands.



MN T

0,000 - m Square

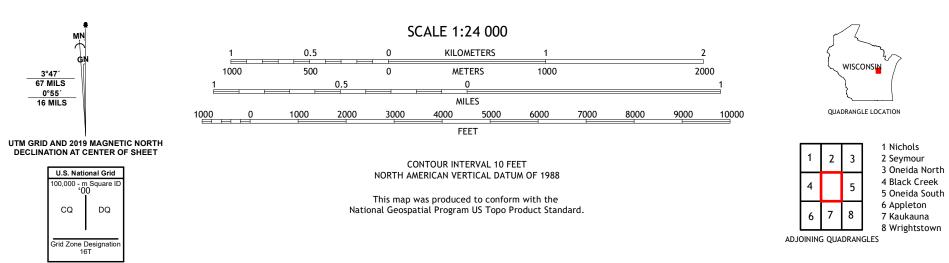
Grid Zone Designation 16T

DQ

CQ

3°47′ 67 MILS

0°55′ 16 MILS





FREEDOM, WI 2022

