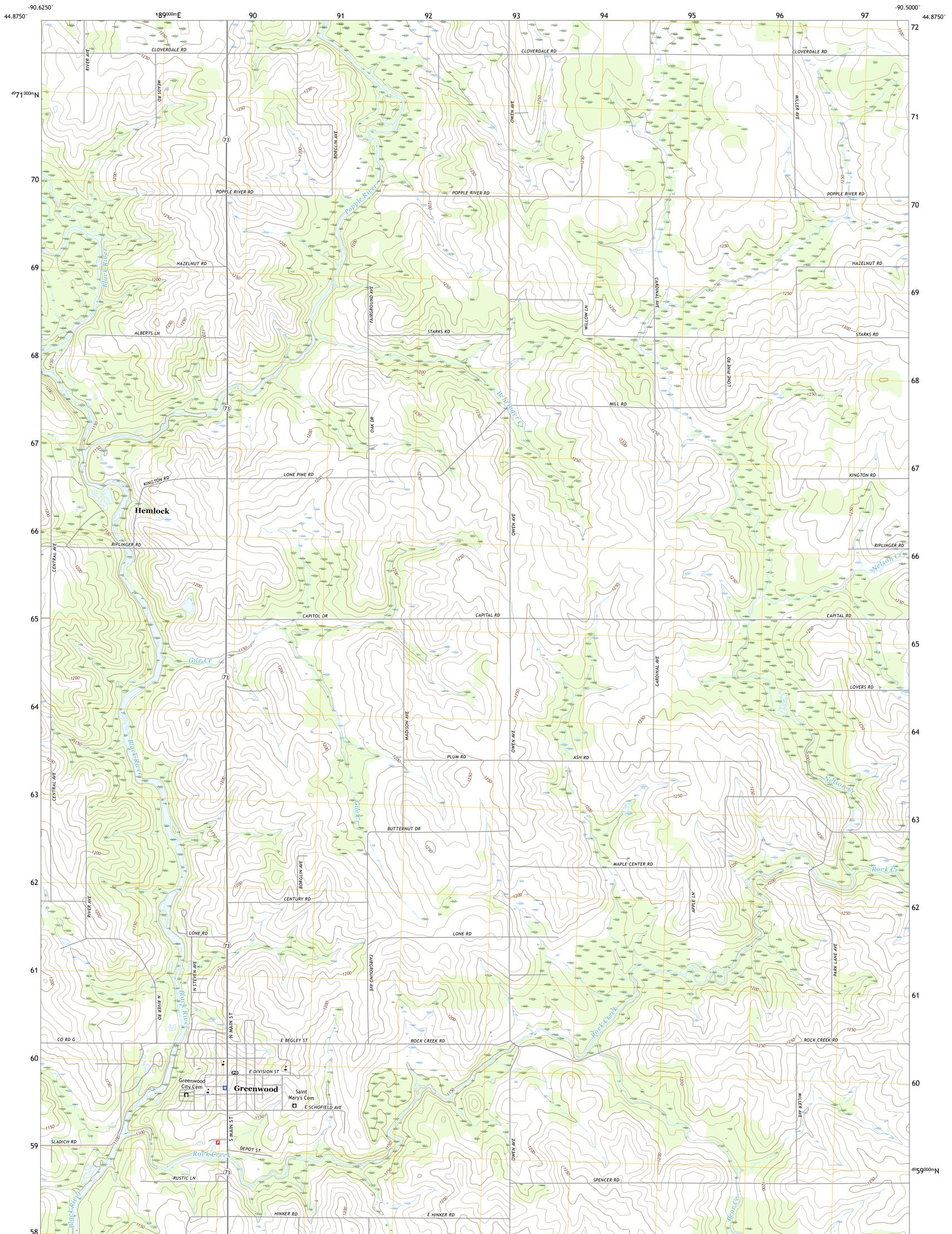



U.S. DEPARTMENT OF THE INTERIOR U.S. GEOLOGICAL SURVEY



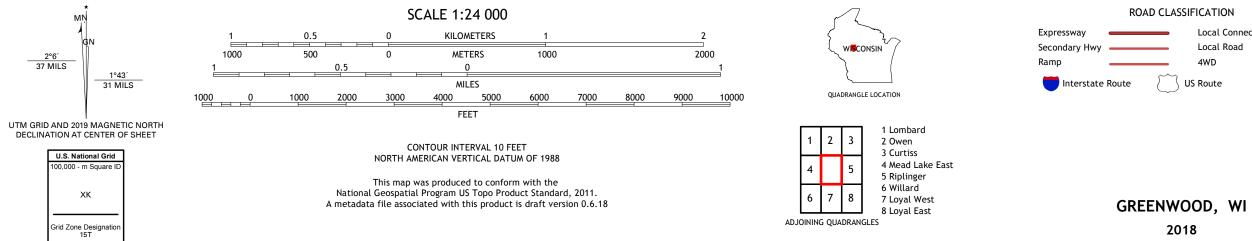
GREENWOOD QUADRANGLE WISCONSIN - CLARK COUNTY 7.5-MINUTE SERIES





Produced by the United States Geological Survey North American Datum of 1983 (NAD83) World Geodetic System of 1984 (WGS84). Projection and 1 000-meter grid:Universal Transverse Mercator, Zone 15T This map is not a legal document. Boundaries may be generalized for this map scale. Private lands within government reservations may not be shown. Obtain permission before entering private lands.

Imagery.... Roads..... Names.....NAIP, July 2017 - November 2017 U.S. Census Bureau, 2018GNIS, 1980 - 2018 Public Land Survey System..... Wetlands.....FWS National Wetlands Inventory 1996



ROAD CLASSIFICATION Local Connector Local Road ____ 4WD US Route State Route

