
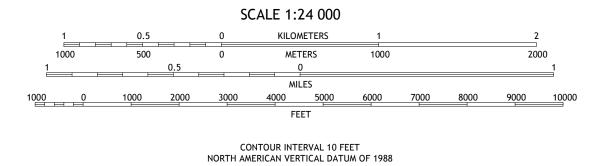


Wetlands

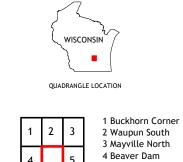


Grid Zone Designation 16T



This map was produced to conform with the National Geospatial Program US Topo Product Standard, 2011.

A metadata file associated with this product is draft version 0.6.18



ADJOINING QUADRANGLES

5 Mayville South

6 Reeseville

7 Clyman

8 Hustisford





