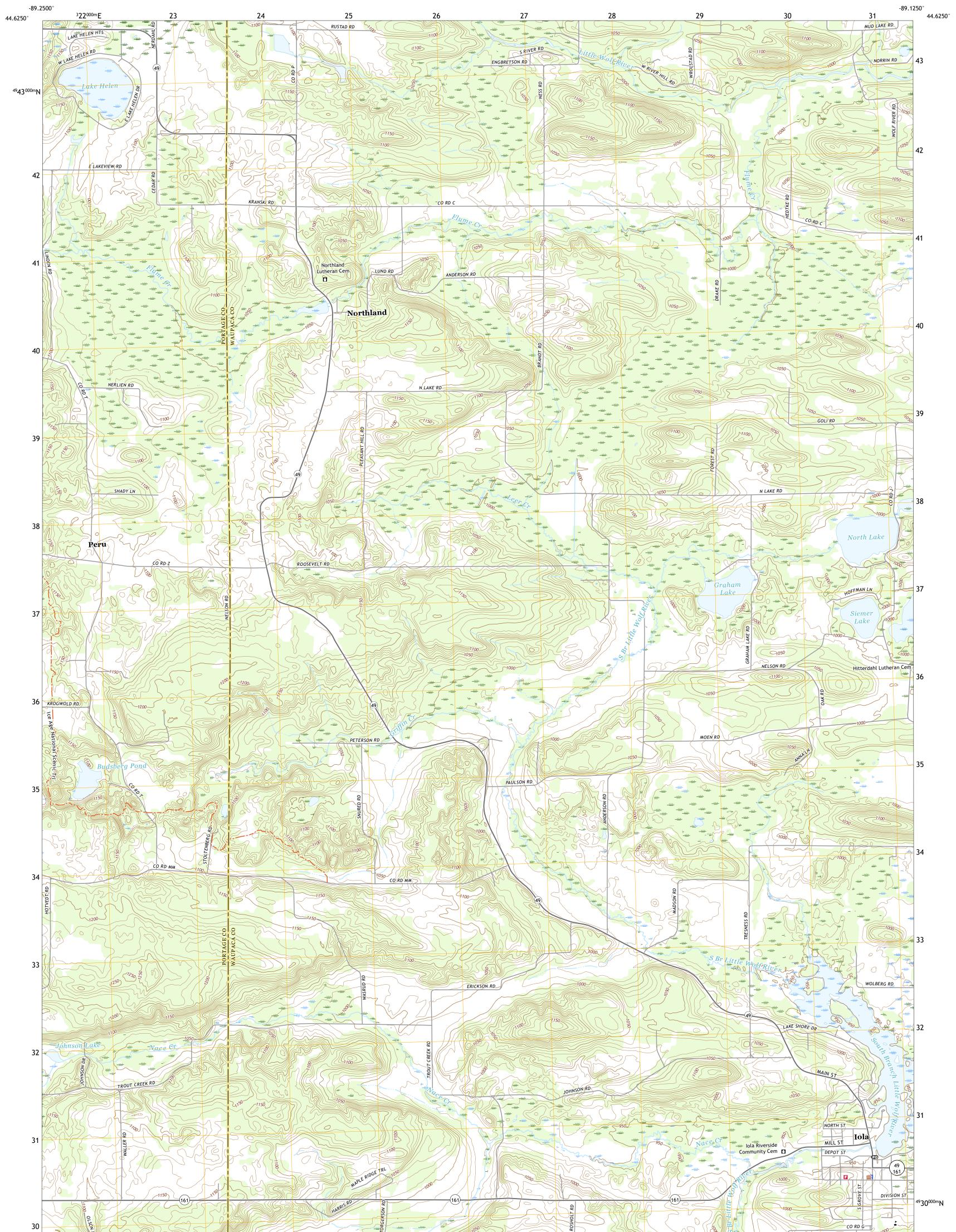
Science for a changing world U.S. DEPARTMENT OF THE INTERIOR U.S. GEOLOGICAL SURVEY


The National Map US Topo

IOLA QUADRANGLE WISCONSIN 7.5-MINUTE SERIES





Produced by the United States Geological Survey North American Datum of 1983 (NAD83) World Geodetic System of 1984 (WGS84). Projection and 1 000-meter grid:Universal Transverse Mercator, Zone 16T This map is not a legal document. Boundaries may be generalized for this map scale. Private lands within government reservations may not be shown. Obtain permission before entering private lands.



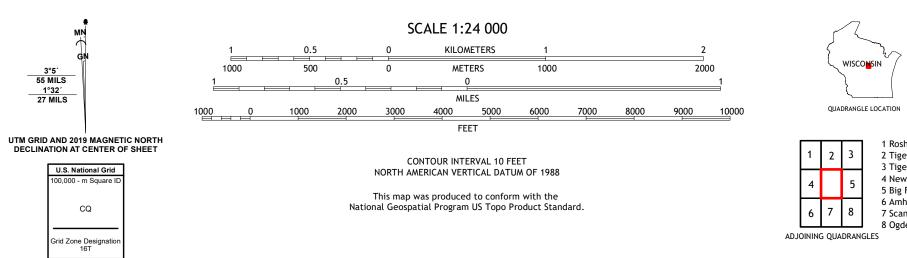
MN (

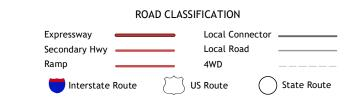
CQ

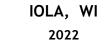
Grid Zone Designation 16T

3°5′ 55 MILS

1°32′ 27 MILS







1 Rosholt

3 Tigerton 4 New Hope

5 Big Falls

6 Amherst 7 Scandinavia

8 Ogdensburg

2 Tigerton NW