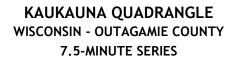
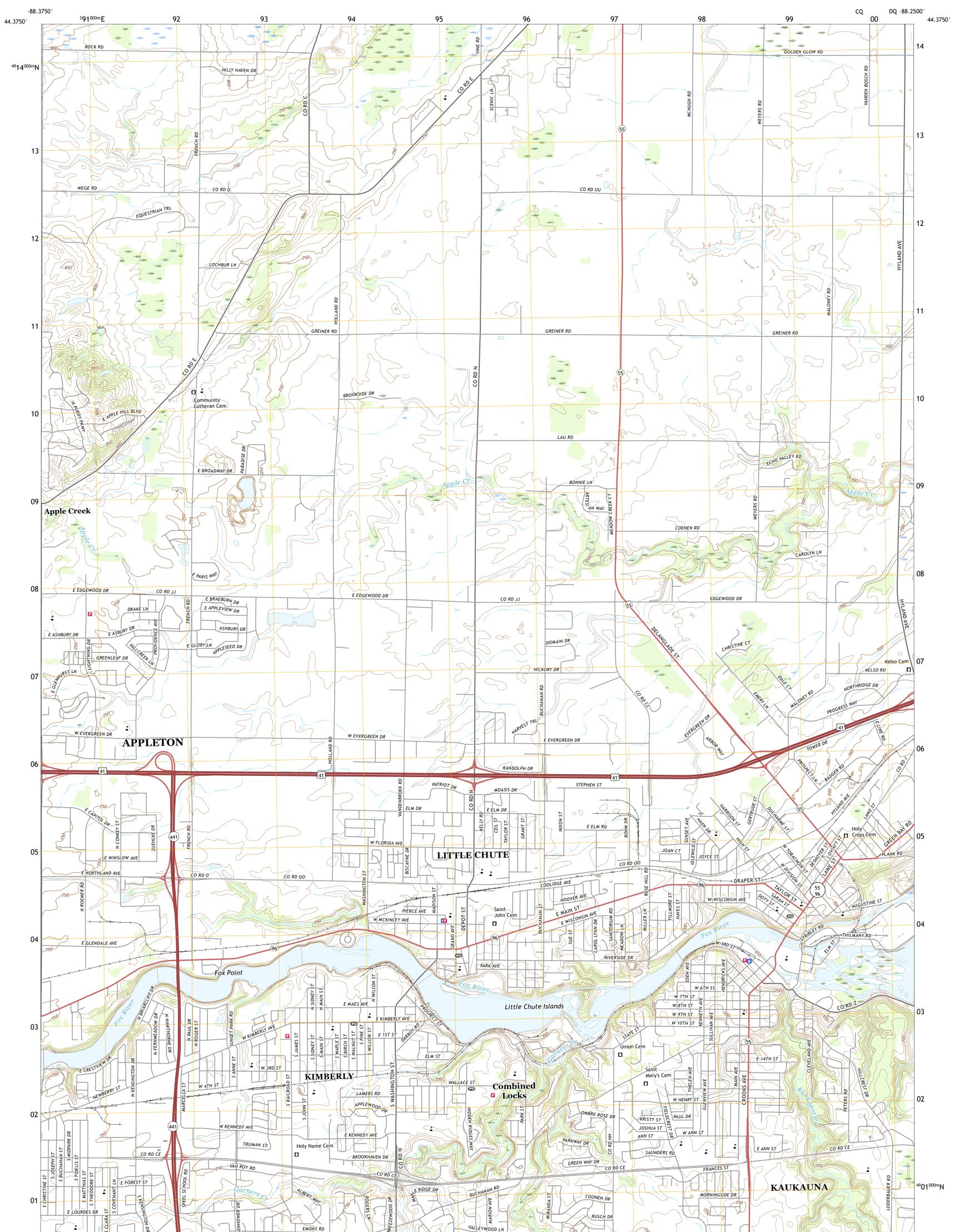


U.S. DEPARTMENT OF THE INTERIOR U.S. GEOLOGICAL SURVEY





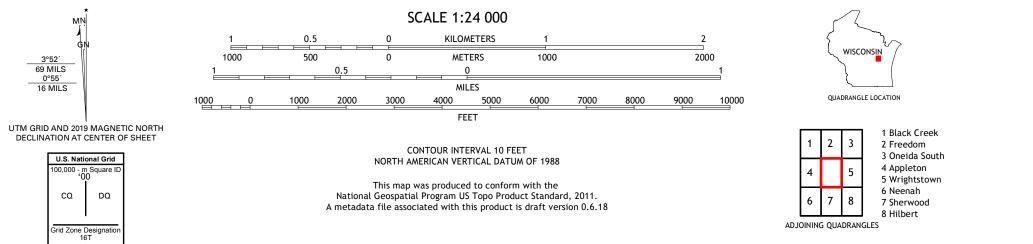




Produced by the United States Geological Survey North American Datum of 1983 (NAD83) World Geodetic System of 1984 (WGS84). Projection and 1 000-meter grid: Universal Transverse Mercator, Zone 16T This map is not a legal document. Boundaries may be generalized for this map scale. Private lands within government reservations may not be shown. Obtain permission before entering private lands.

Imagery.... Roads..... ...NAIP, September 2017 - November 2017 Names.... n Dataset, 2016 - 2018 n Dataset, 2010 file 2016 - 2017BLM, 2017 - 2018 Hydrography......National Hydrography Dataset, 2007 Contours......Multiple sources; see metadata file 2016 -Public Land Survey System Public Land Survey System.... Wetlands Wetlands..... ...FWS National Inventory 1993

3°52′ 69 MILS





KAUKAUNA, WI

2018

