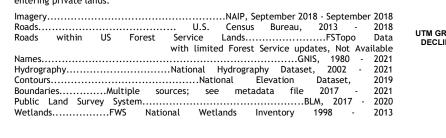




Produced by the United States Geological Survey North American Datum of 1983 (NAD83) World Geodetic System of 1984 (WGS84). Projection and 1 000-meter grid:Universal Transverse Mercator, Zone 15T\16T This map is not a legal document. Boundaries may be generalized for this map scale. Private lands within government reservations may not be shown. Obtain permission before entering private lands.



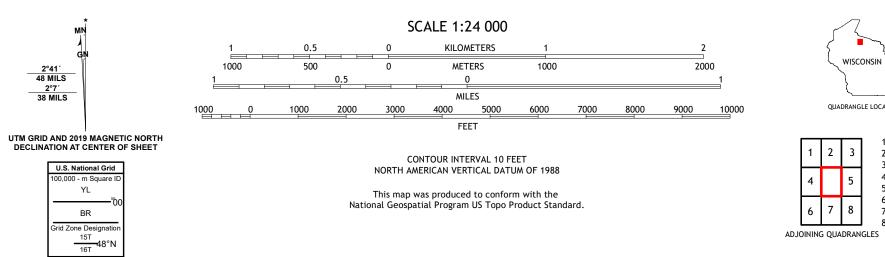
МŅ

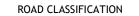
YL


BR

2°41′ 48 MILS

2°7′ 38 MILS







WISCONSIN

QUADRANGLE LOCATION

1 2 3

6 7 8

5

1 Wilson Lake

4 Pike Lake

5 Fence Lake

2 Powell 3 Manitowish Lake

6 Pike Lake SE 7 Lac du Flambeau SW 8 Mercer Lake

Check with local Forest Service unit for current travel conditions and restrictions.



