
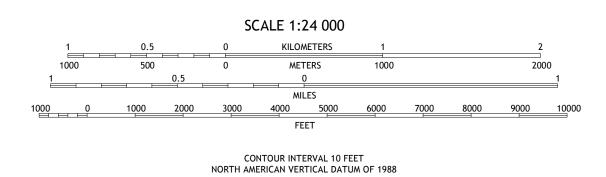


Wetlands

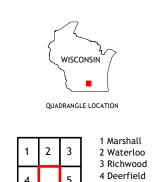


CN

Grid Zone Designation



This map was produced to conform with the National Geospatial Program US Topo Product Standard, 2011. A metadata file associated with this product is draft version 0.6.18



ADJOINING QUADRANGLES

5 Jefferson

6 Rockdale 7 Busseyville

8 Fort Atkinson

