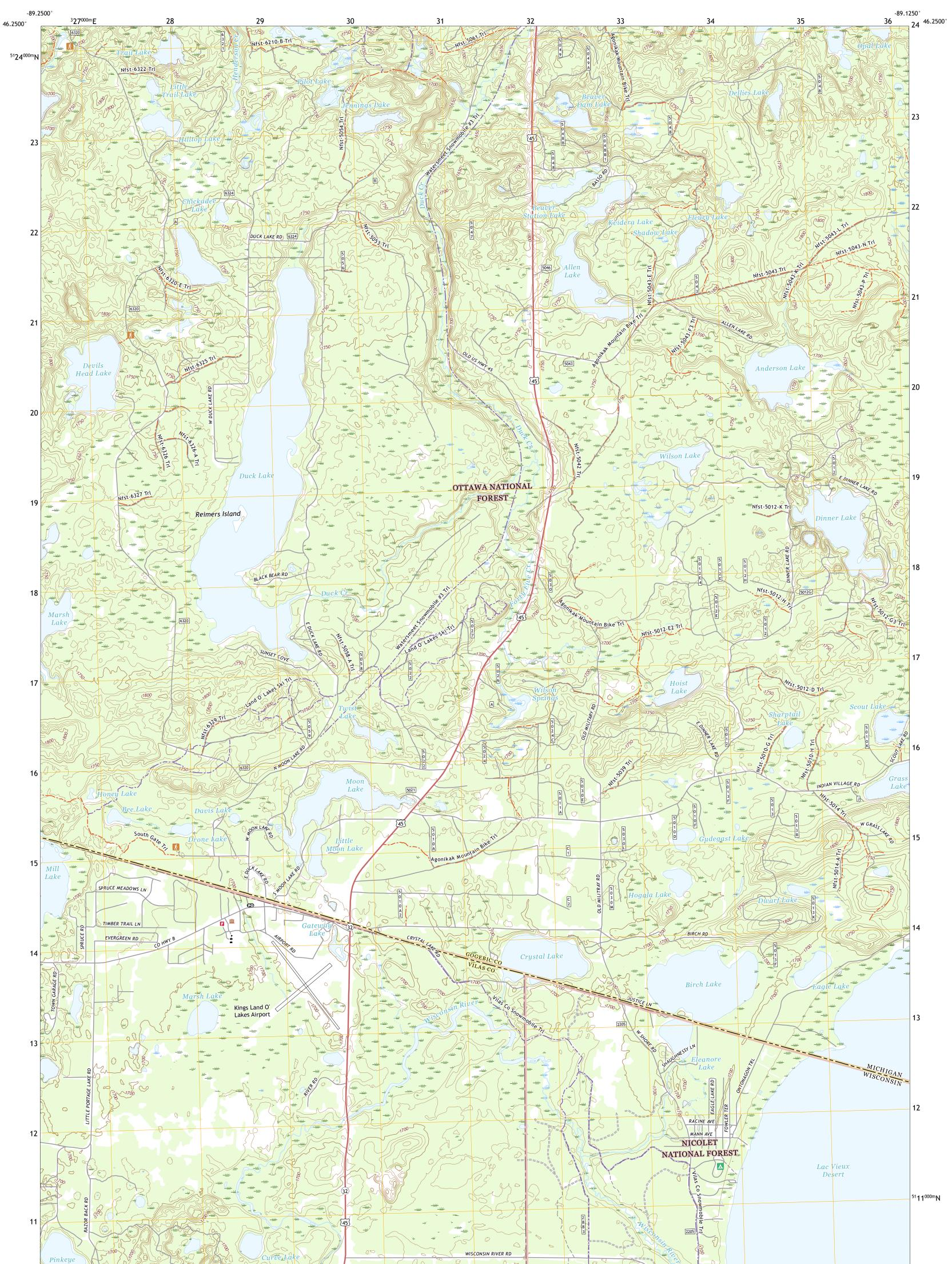


USEST SEPARCE USEST SEPARCE



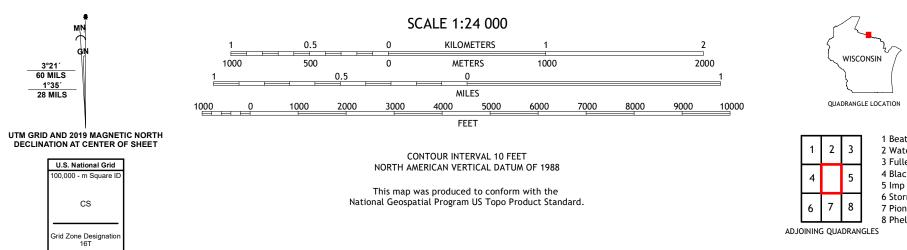


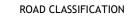
Produced by the United States Geological Survey North American Datum of 1983 (NAD83) World Geodetic System of 1984 (WGS84). Projection and 1 000-meter grid:Universal Transverse Mercator, Zone 16T This map is not a legal document. Boundaries may be generalized for this map scale. Private lands within government reservations may not be shown. Obtain permission before entering private lands.

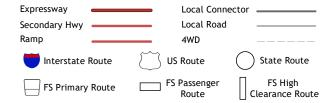
MŅ T

3°21′ 60 MILS

1°35′ 28 MILS







WISCONSIN

5

1 Beaton

3 Fuller

2 Watersmeet

4 Black Oak Lake

5 Imp Lake 6 Stormy Lake 7 Pioneer Lake 8 Phelps

Check with local Forest Service unit for current travel conditions and restrictions.

LAND O' LAKES, WI, MI

