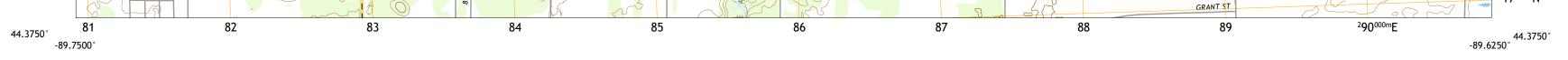


## U.S. DEPARTMENT OF THE INTERIOR U.S. GEOLOGICAL SURVEY

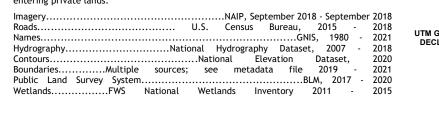


MEEHAN QUADRANGLE WISCONSIN 7.5-MINUTE SERIES





**Produced by the United States Geological Survey** North American Datum of 1983 (NAD83) World Geodetic System of 1984 (WGS84). Projection and 1 000-meter grid:Universal Transverse Mercator, Zone 16T This map is not a legal document. Boundaries may be generalized for this map scale. Private lands within government reservations may not be shown. Obtain permission before entering private lands.

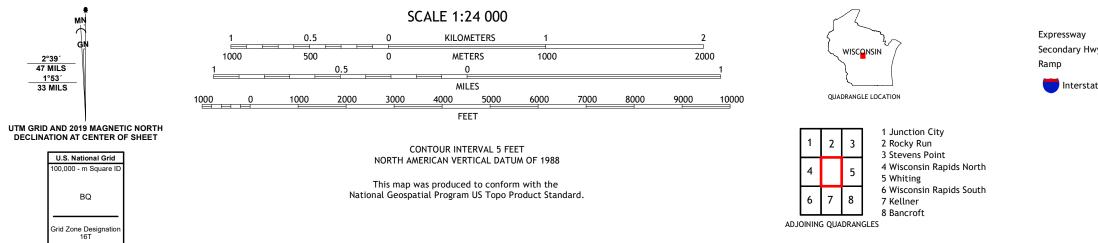


MN (

BQ

2°39′ 47 MILS

1°53´ 33 MILS



ROAD CLASSIFICATION Local Connector Local Road Secondary Hwy 🗕 \_\_\_\_\_ 4WD \_\_\_\_\_ US Route State Route Interstate Route

MEEHAN, WI

2022

