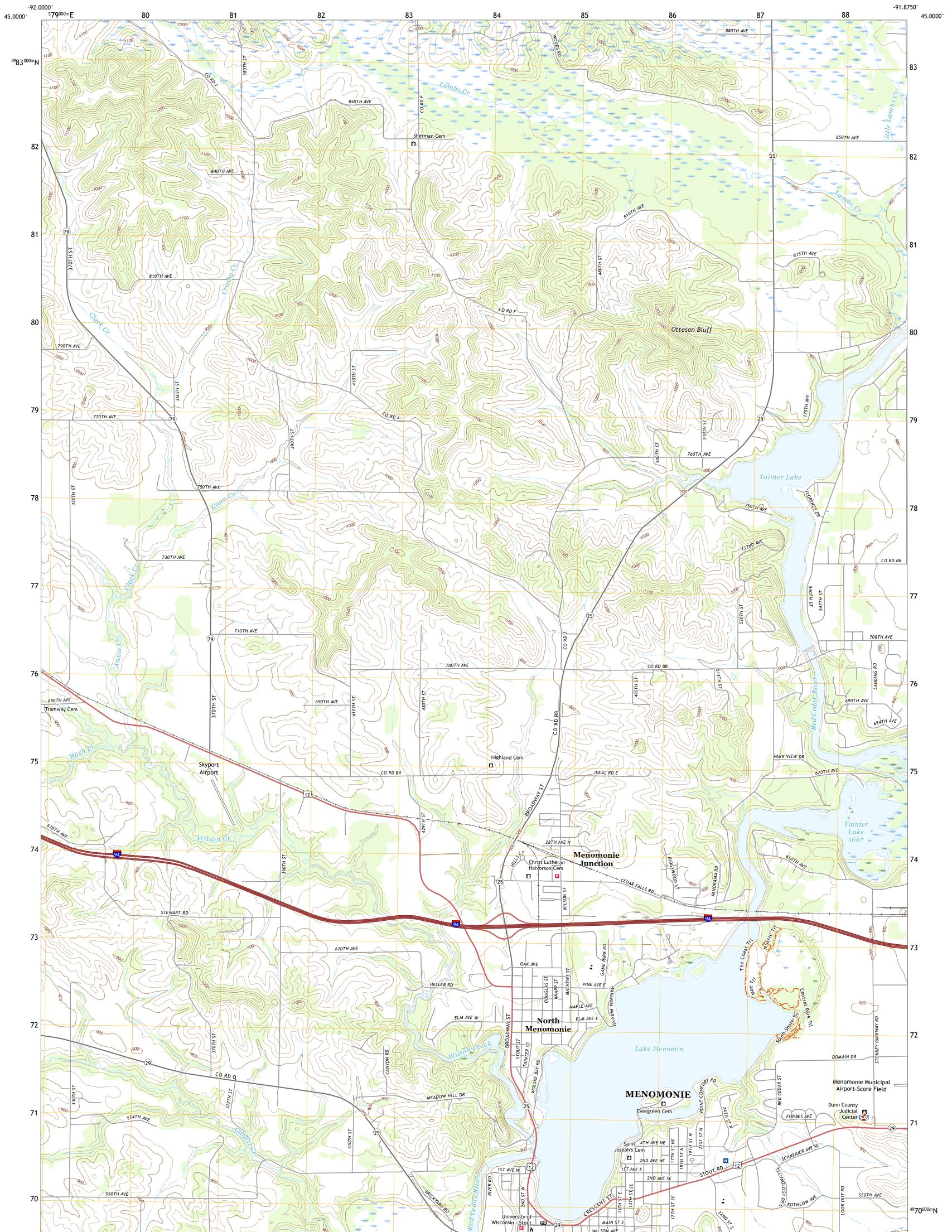
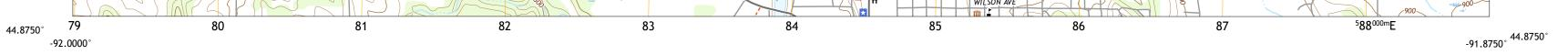




MENOMONIE NORTH QUADRANGLE WISCONSIN - DUNN COUNTY 7.5-MINUTE SERIES



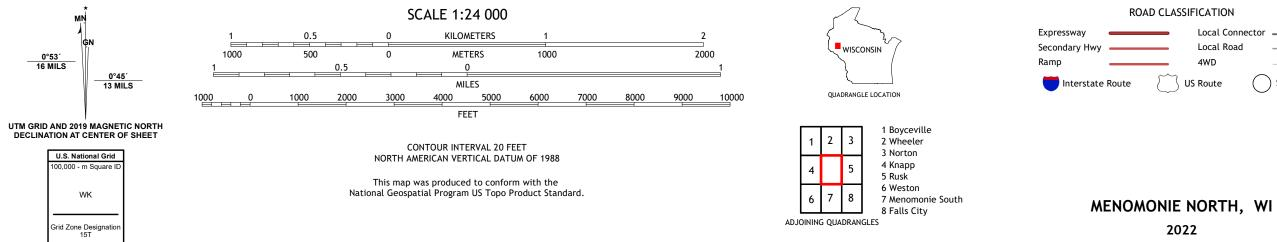


Produced by the United States Geological Survey North American Datum of 1983 (NAD83) World Geodetic System of 1984 (WGS84). Projection and 1 000-meter grid:Universal Transverse Mercator, Zone 15T This map is not a legal document. Boundaries may be generalized for this map scale. Private lands within government reservations may not be shown. Obtain permission before entering private lands.

Imagery......NAIP, August 2018 - August 2018 Roads......GNIS, 1980 - 2021 Hydrography......GNIS, 1980 - 2021 Hydrography......National Hydrography Dataset, 2006 - 2018 Contours.....National Elevation Dataset, Not Available Boundaries.....Multiple sources; see metadata file 2019 - 2021 Public Land Survey System......BLM, 2020 Wetlands.....FWS National Wetlands Inventory 2014

MŅ

0°53′ 16 MILS



ROAD CLASSIFICATION Local Connector \_\_\_\_ Local Road \_\_\_\_\_ 4WD US Route State Route

2022

