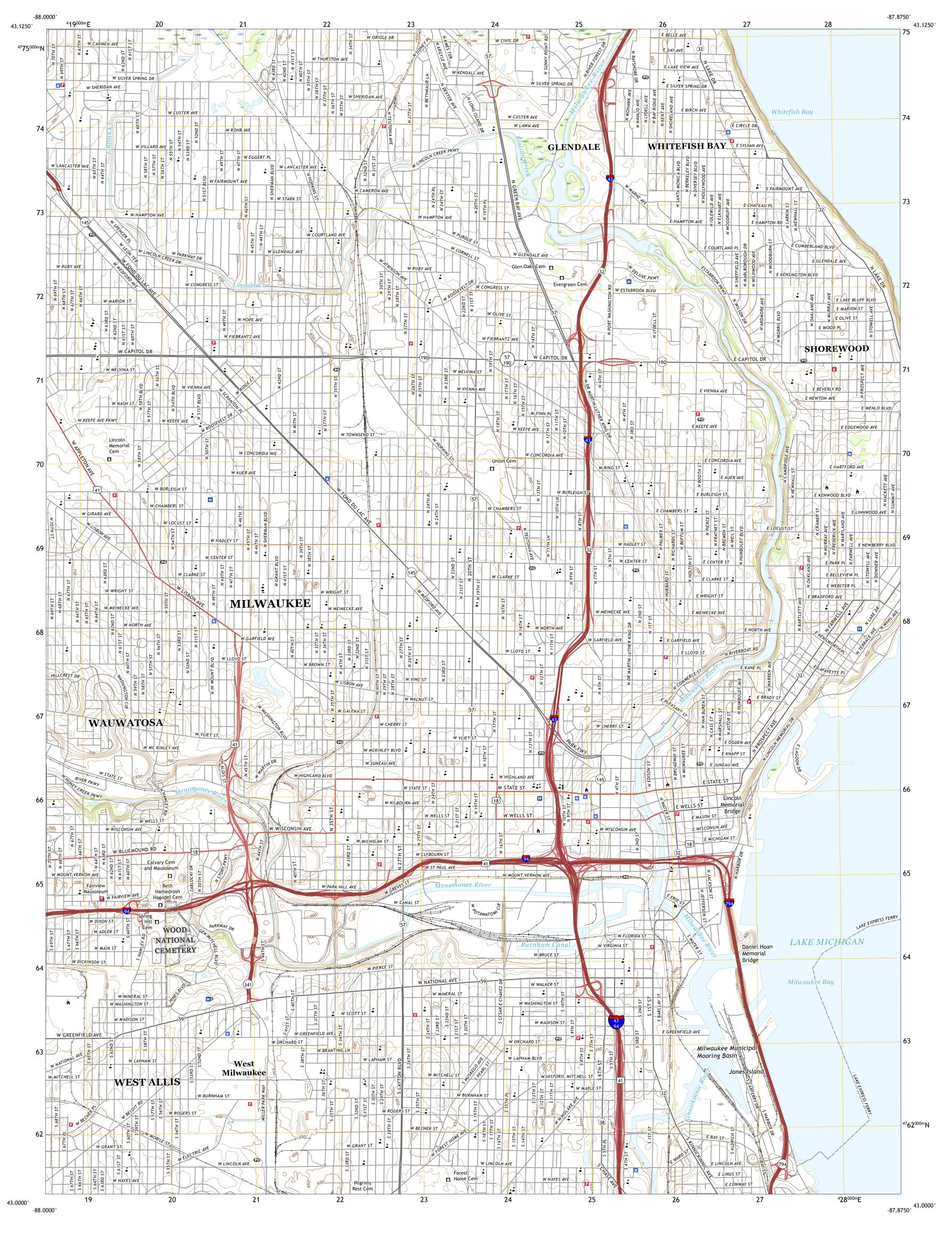
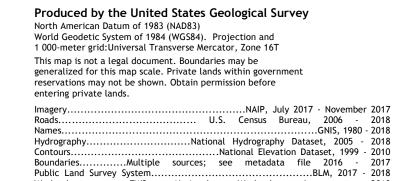

7.5-MINUTE SERIES



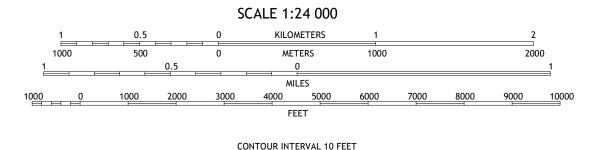


Wetlands



DN

Grid Zone Designat 16T

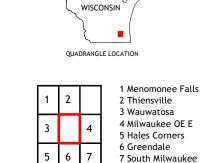


NORTH AMERICAN VERTICAL DATUM OF 1988

This map was produced to conform with the

National Geospatial Program US Topo Product Standard, 2011.

A metadata file associated with this product is draft version 0.6.18



ADJOINING QUADRANGLES



