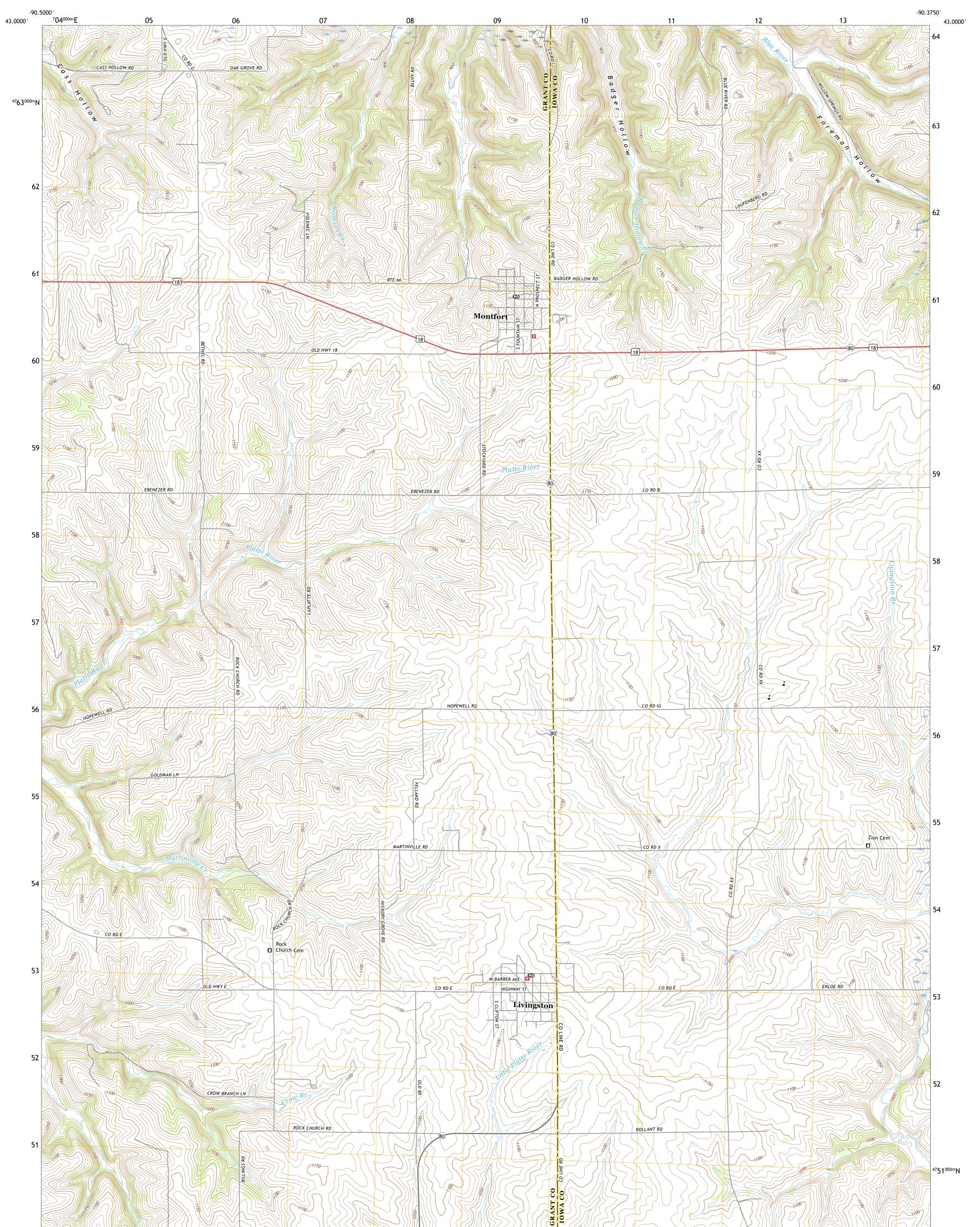




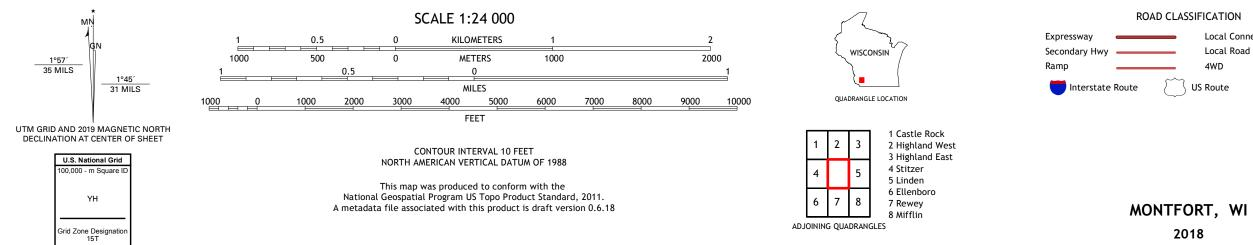
MONTFORT QUADRANGLE WISCONSIN 7.5-MINUTE SERIES

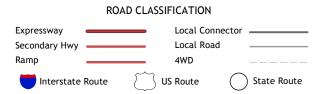




Produced by the United States Geological Survey North American Datum of 1983 (NAD83) World Geodetic System of 1984 (WGS84). Projection and 1 000-meter grid:Universal Transverse Mercator, Zone 15T This map is not a legal document. Boundaries may be generalized for this map scale. Private lands within government reservations may not be shown. Obtain permission before entering private lands.

Public Land Survey System.... Wetlands.....FWS National Wetlands 2006 Inventory





2018

