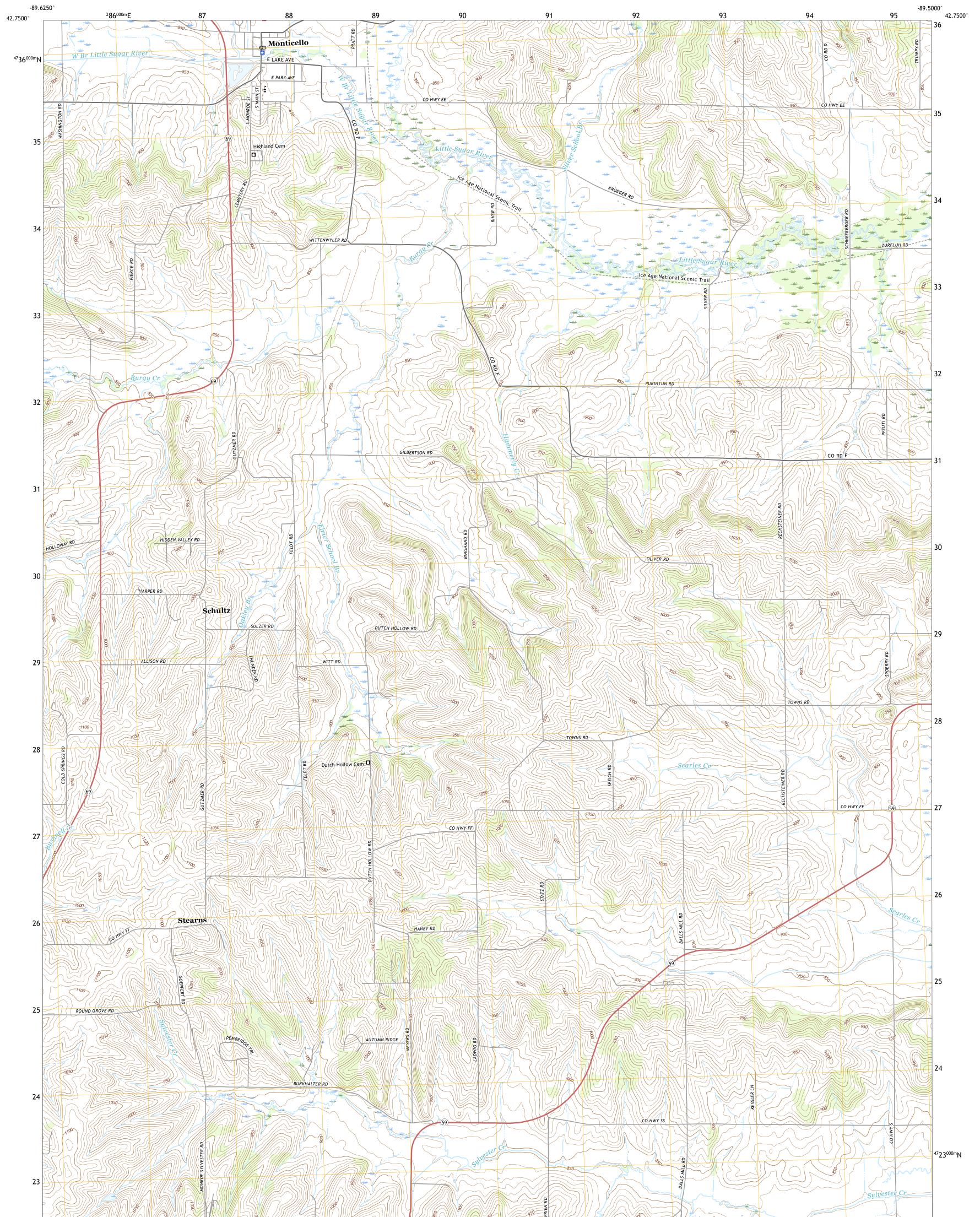
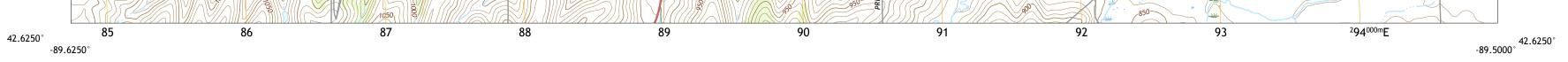


U.S. DEPARTMENT OF THE INTERIOR U.S. GEOLOGICAL SURVEY



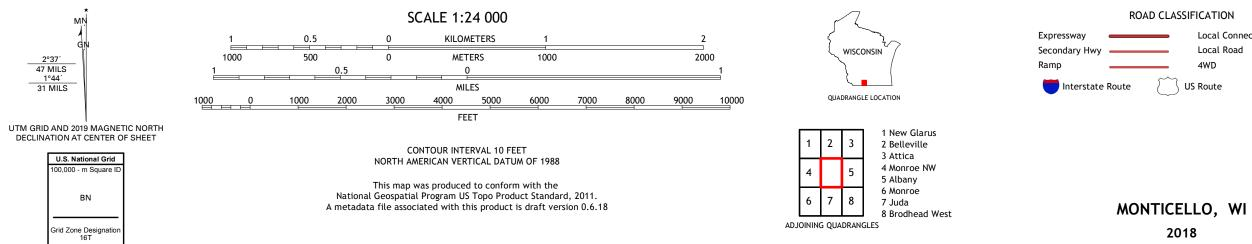






Produced by the United States Geological Survey North American Datum of 1983 (NAD83) World Geodetic System of 1984 (WGS84). Projection and 1 000-meter grid:Universal Transverse Mercator, Zone 16T This map is not a legal document. Boundaries may be generalized for this map scale. Private lands within government reservations may not be shown. Obtain permission before entering private lands.

Public Land Survey System..... Wetlands......FWS National Wetlands 2000 Inventory



ROAD CLASSIFICATION Local Connector Local Road _____ ____ 4WD US Route State Route

2018

NSN. 7643016403522 NGA REF NO. US GS X 24 K 29975