


Hydrography.......National Hydrography Dataset, 2005 - 2018
Contours.......National Elevation Dataset, 1998
Boundaries.......Multiple sources; see metadata file 2016 - 2021
Public Land Survey System........BLM, 2017 - 2020
Wetlands.....FWS National Wetlands Inventory 1999 - 2013

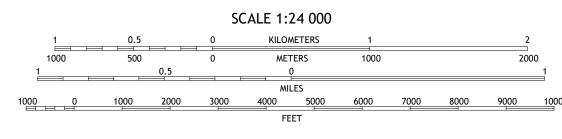


U.S. National Grid 100,000 - m Square ID

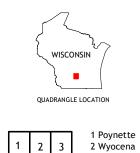
CP

CN

Grid Zone Designation



CONTOUR INTERVAL 10 FEET NORTH AMERICAN VERTICAL DATUM OF 1988 This map was produced to conform with the National Geospatial Program US Topo Product Standard.



ADJOINING QUADRANGLES

4 Arlington 5 North Bristol

6 Waunakee 7 De Forest

8 Sun Prairie



