
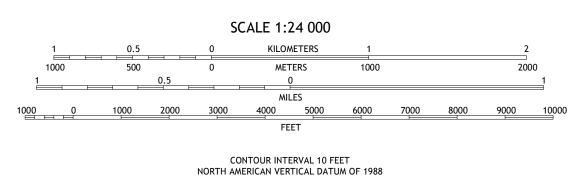


Wetlands

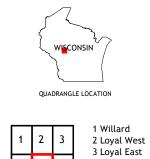


XK

Grid Zone Designation



This map was produced to conform with the National Geospatial Program US Topo Product Standard, 2011. A metadata file associated with this product is draft version 0.6.18



ADJOINING QUADRANGLES

4 Columbia

6 Hatfield 7 Hatfield NE

8 City Point NW

5 Granton



