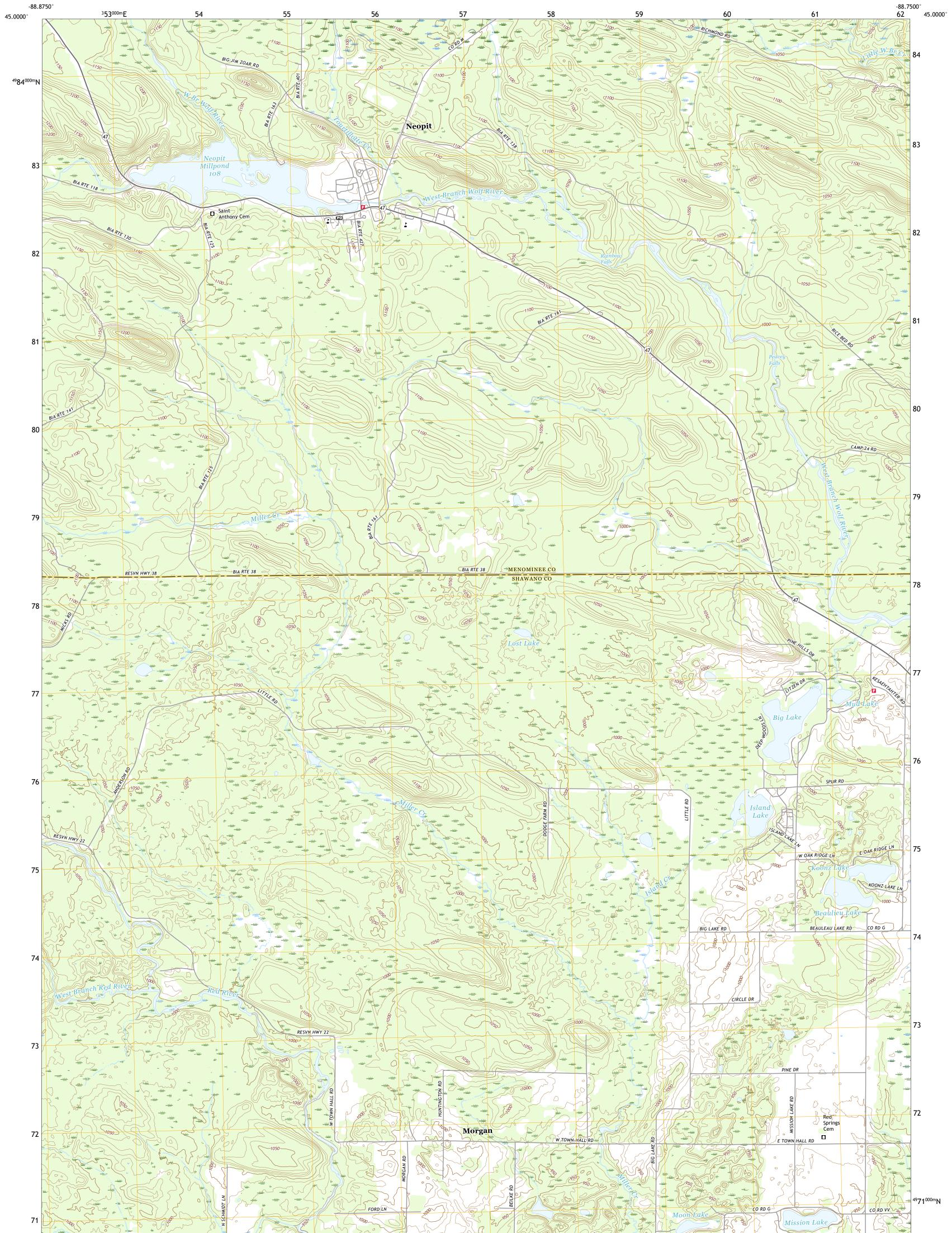


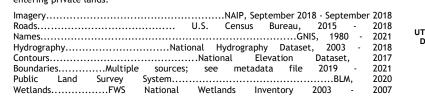


NEOPIT QUADRANGLE WISCONSIN 7.5-MINUTE SERIES



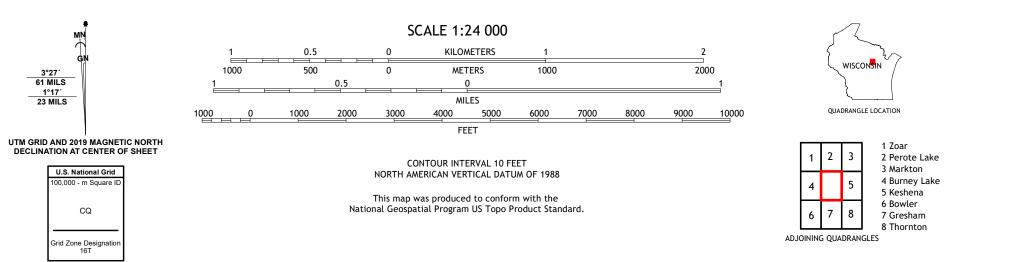


**Produced by the United States Geological Survey** North American Datum of 1983 (NAD83) World Geodetic System of 1984 (WGS84). Projection and 1 000-meter grid:Universal Transverse Mercator, Zone 16T This map is not a legal document. Boundaries may be generalized for this map scale. Private lands within government reservations may not be shown. Obtain permission before entering private lands.



3°27′ 61 MILS

1°17′ 23 MILS





NSN. 7643016403550 NGA REF NO.USGSX24K31570

