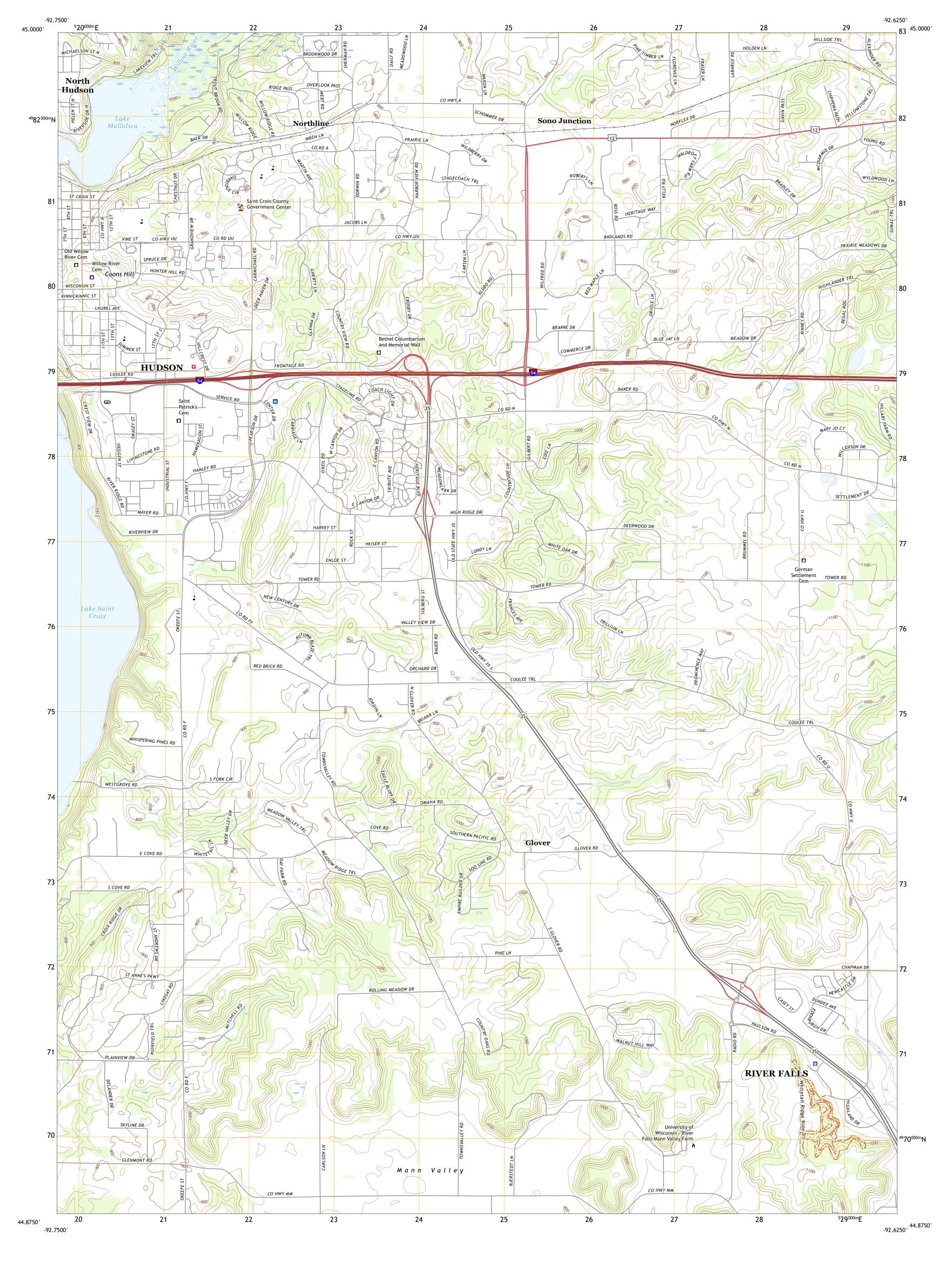
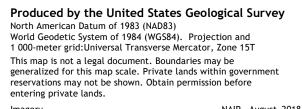

7.5-MINUTE SERIES



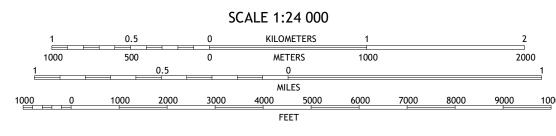


Imagery..... Roads...... Names..... Public Land Survey System..... Public Land Survey System.......BLM, 2017 - 2020 Wetlands......FWS National Wetlands Inventory 2001 - 2010



WK

Grid Zone Designati 15T







ADJOINING QUADRANGLES

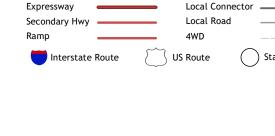
2 Somerset South

6 Prescott 7 River Falls West 8 River Falls East

4 Hudson

5 Roberts

3 New Richmond South



ROAD CLASSIFICATION

NORTHLINE, WI

2022