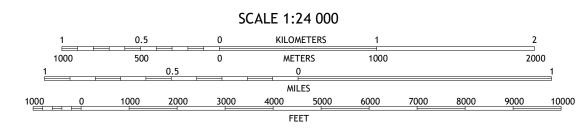


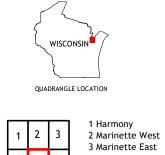
DQ

Grid Zone Designation 16T



CONTOUR INTERVAL 10 FEET NORTH AMERICAN VERTICAL DATUM OF 1988

This map was produced to conform with the National Geospatial Program US Topo Product Standard.

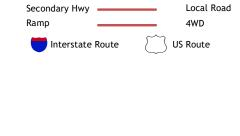


ADJOINING QUADRANGLES

4 Oconto East 5 Green Bay (All Water)

6 Oconto SE 7 Little Sturgeon SW

8 Little Sturgeon



ROAD CLASSIFICATION

Local Connector ____

State Route