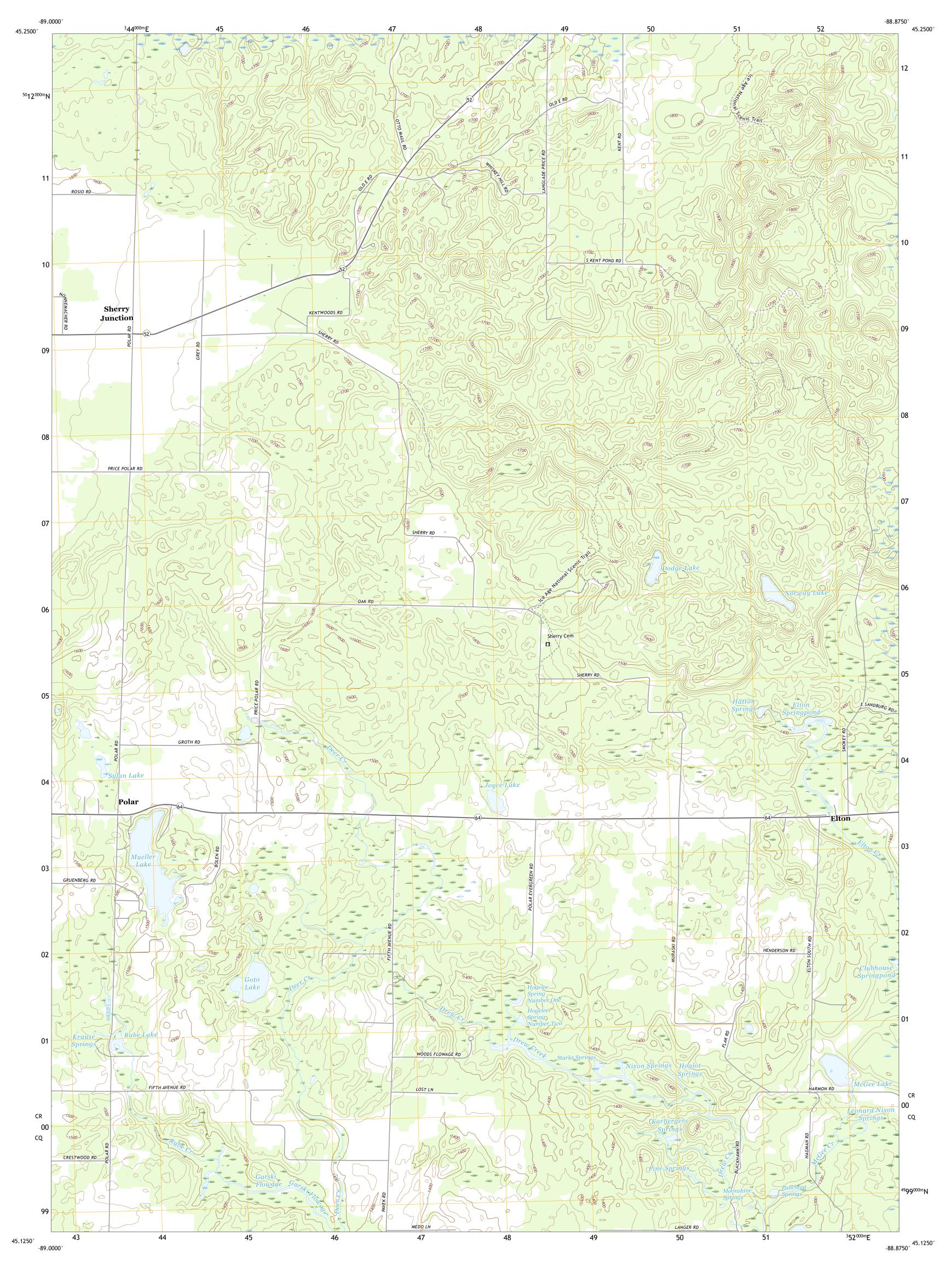


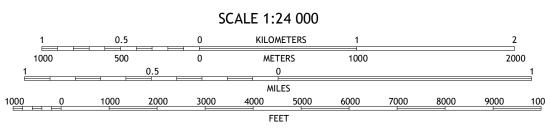
7.5-MINUTE SERIES





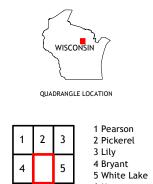


Grid Zone Designation



CONTOUR INTERVAL 20 FEET NORTH AMERICAN VERTICAL DATUM OF 1988

This map was produced to conform with the National Geospatial Program US Topo Product Standard, 2011. A metadata file associated with this product is draft version 0.6.18



ADJOINING QUADRANGLES

6 Mattoon 7 Zoar 8 Perote Lake



