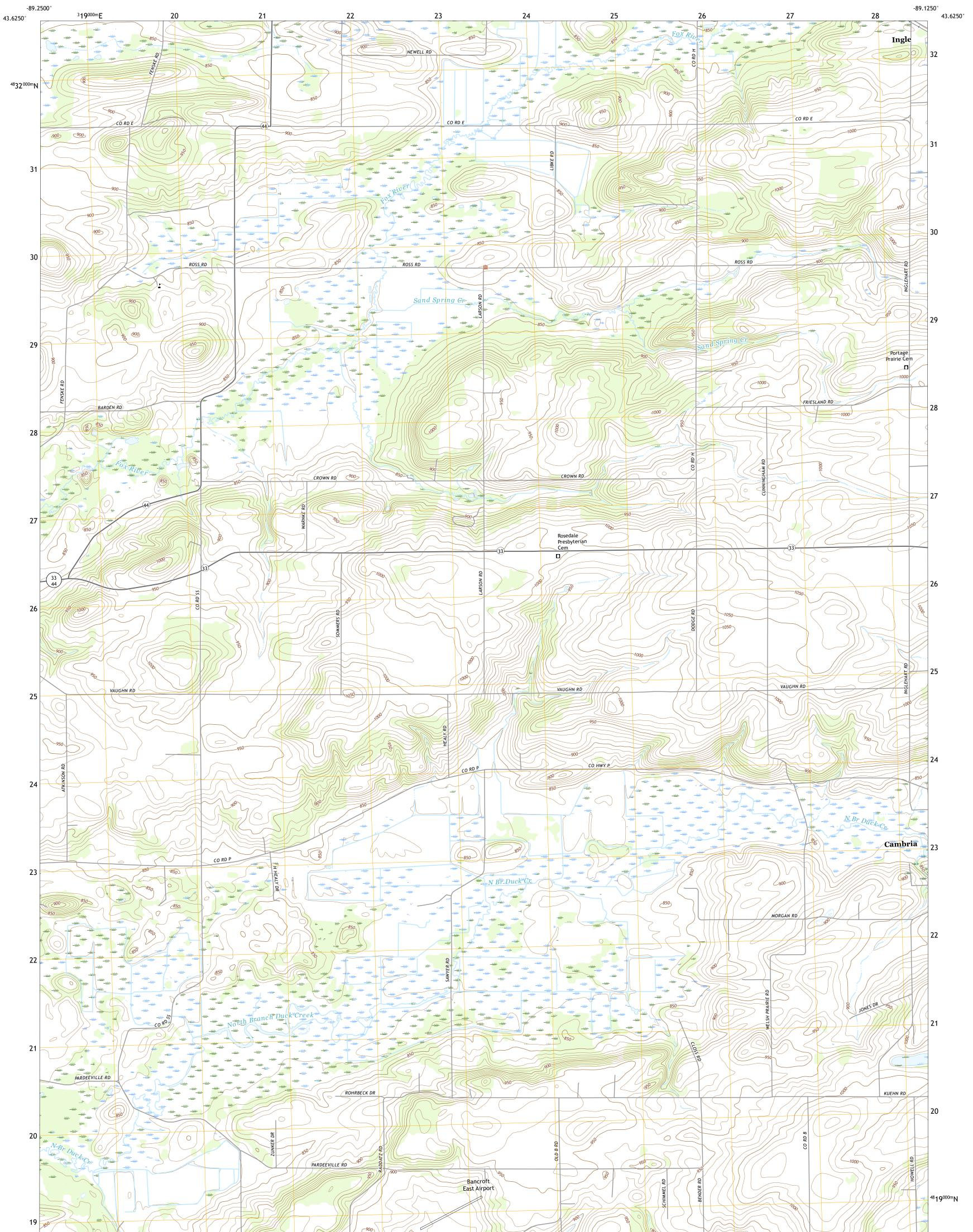
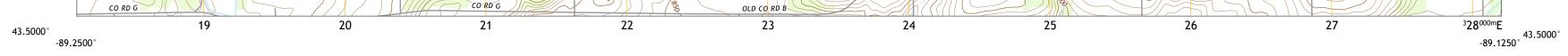


U.S. DEPARTMENT OF THE INTERIOR U.S. GEOLOGICAL SURVEY



SAND SPRING CREEK QUADRANGLE WISCONSIN - COLUMBIA COUNTY 7.5-MINUTE SERIES





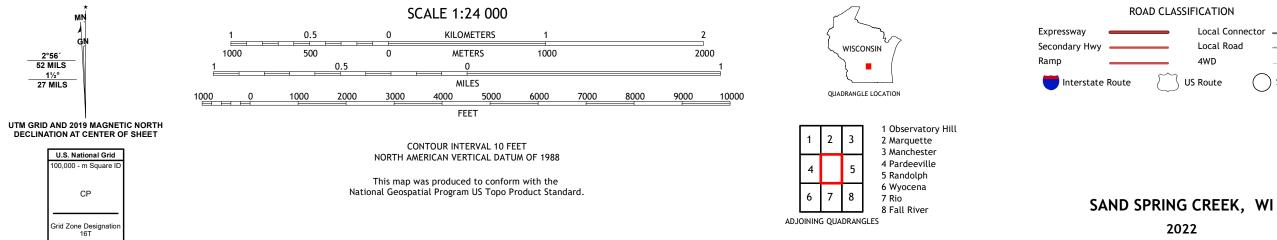
Produced by the United States Geological Survey North American Datum of 1983 (NAD83) World Geodetic System of 1984 (WGS84). Projection and 1 000-meter grid:Universal Transverse Mercator, Zone 16T This map is not a legal document. Boundaries may be generalized for this map scale. Private lands within government reservations may not be shown. Obtain permission before entering private lands.

MŅ

CP

2°56′ 52 MILS

1½° 27 MILS



ROAD CLASSIFICATION Local Connector 🛛 🗕 Local Road Secondary Hwy _____ 4WD US Route State Route Interstate Route

2022

