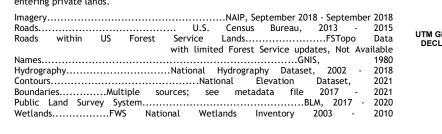




**Produced by the United States Geological Survey** North American Datum of 1983 (NAD83) World Geodetic System of 1984 (WGS84). Projection and 1 000-meter grid:Universal Transverse Mercator, Zone 16T This map is not a legal document. Boundaries may be generalized for this map scale. Private lands within government reservations may not be shown. Obtain permission before entering private lands.



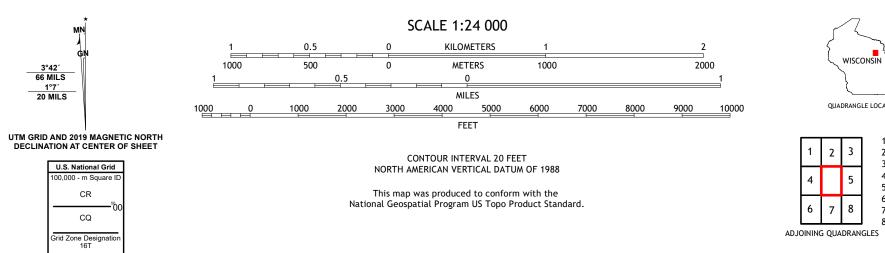
MŅ

CR

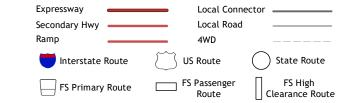
CQ

3°42′ 66 MILS

1°7′ 20 MILS



ROAD CLASSIFICATION



WISCONSIN

QUADRANGLE LOCATION

2 3

7 8

5

1 Reservoir Pond

2 Townsend 3 Wheeler Lake

6 Markton 7 Fredenberg Lake 8 Breed

4 Langlade 5 Mountain Check with local Forest Service unit for current travel conditions and restrictions.



## 2022