

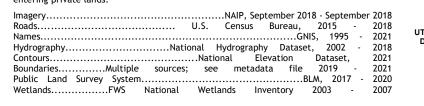
850 Cos 850 Cos





Produced by the United States Geological Survey North American Datum of 1983 (NAD83) World Geodetic System of 1984 (WGS84). Projection and 1 000-meter grid:Universal Transverse Mercator, Zone 16T This map is not a legal document. Boundaries may be generalized for this map scale. Private lands within government reservations may not be shown. Obtain permission before entering private lands.

CO HWY A

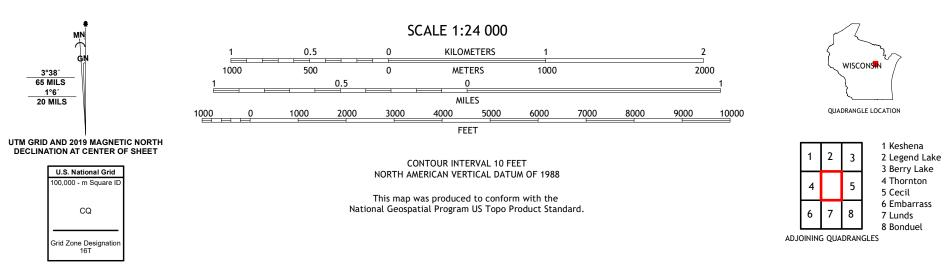


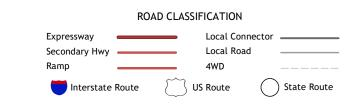
MN (

3°38′ 65 MILS

1°6′ 20 MILS

U.S. DEPARTMENT OF THE INTERIOR U.S. GEOLOGICAL SURVEY





SHAWANO, WI

2022

SHAWANO QUADRANGLE

WISCONSIN

