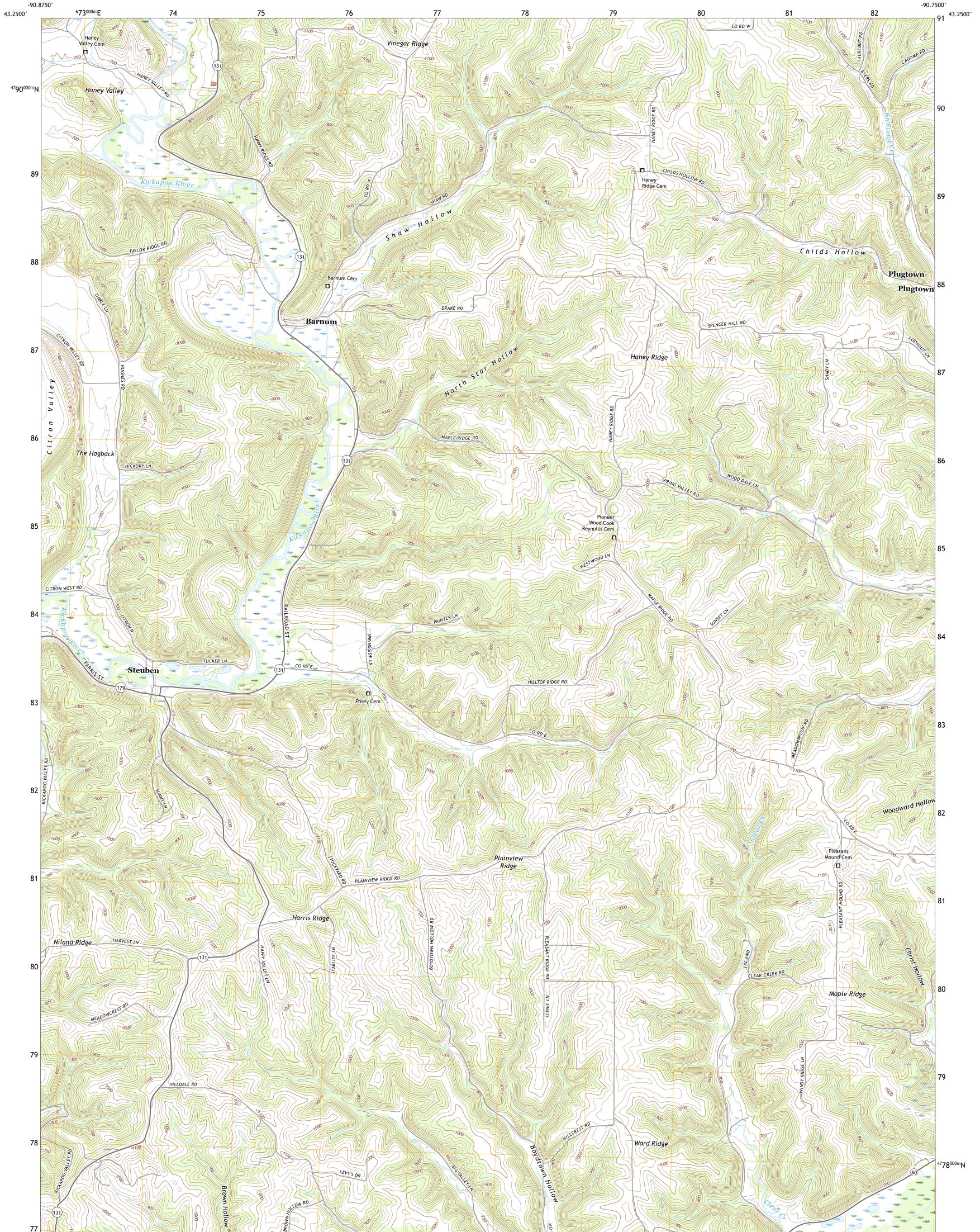





STEUBEN QUADRANGLE WISCONSIN - CRAWFORD COUNTY 7.5-MINUTE SERIES





Produced by the United States Geological Survey North American Datum of 1983 (NAD83) World Geodetic System of 1984 (WGS84). Projection and 1 000-meter grid:Universal Transverse Mercator, Zone 15T This map is not a legal document. Boundaries may be generalized for this map scale. Private lands within government reservations may not be shown. Obtain permission before entering private lands.

 Imagery......NAIP, October 2018 - October 2018

 Roads......NAIP, October 2018 - October 2018

 Roads......Naiperstead

 U.S.
 Census

 Bureau,
 2018

 Names.......GNIS, 1980 - 2021

 Hydrography.....National Hydrography Dataset,
 2005

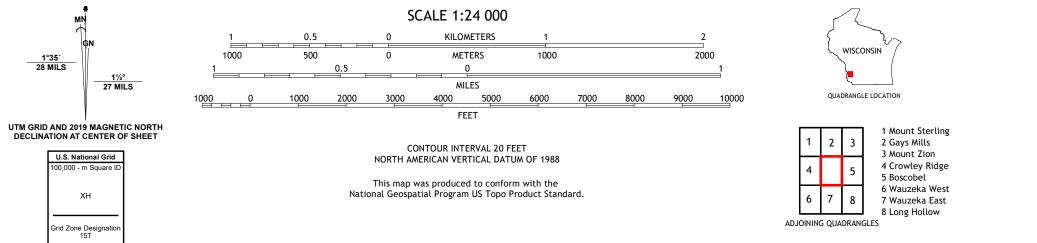
 Contours.....National Elevation Dataset,
 2007

 Boundaries.....Multiple sources; see metadata file 2019 - 2021

 Public Land Survey System.......BLM,
 2020

 Wetlands......FWS
 National
 Wetlands

1°35′ 28 MILS





STEUBEN, WI

2022

