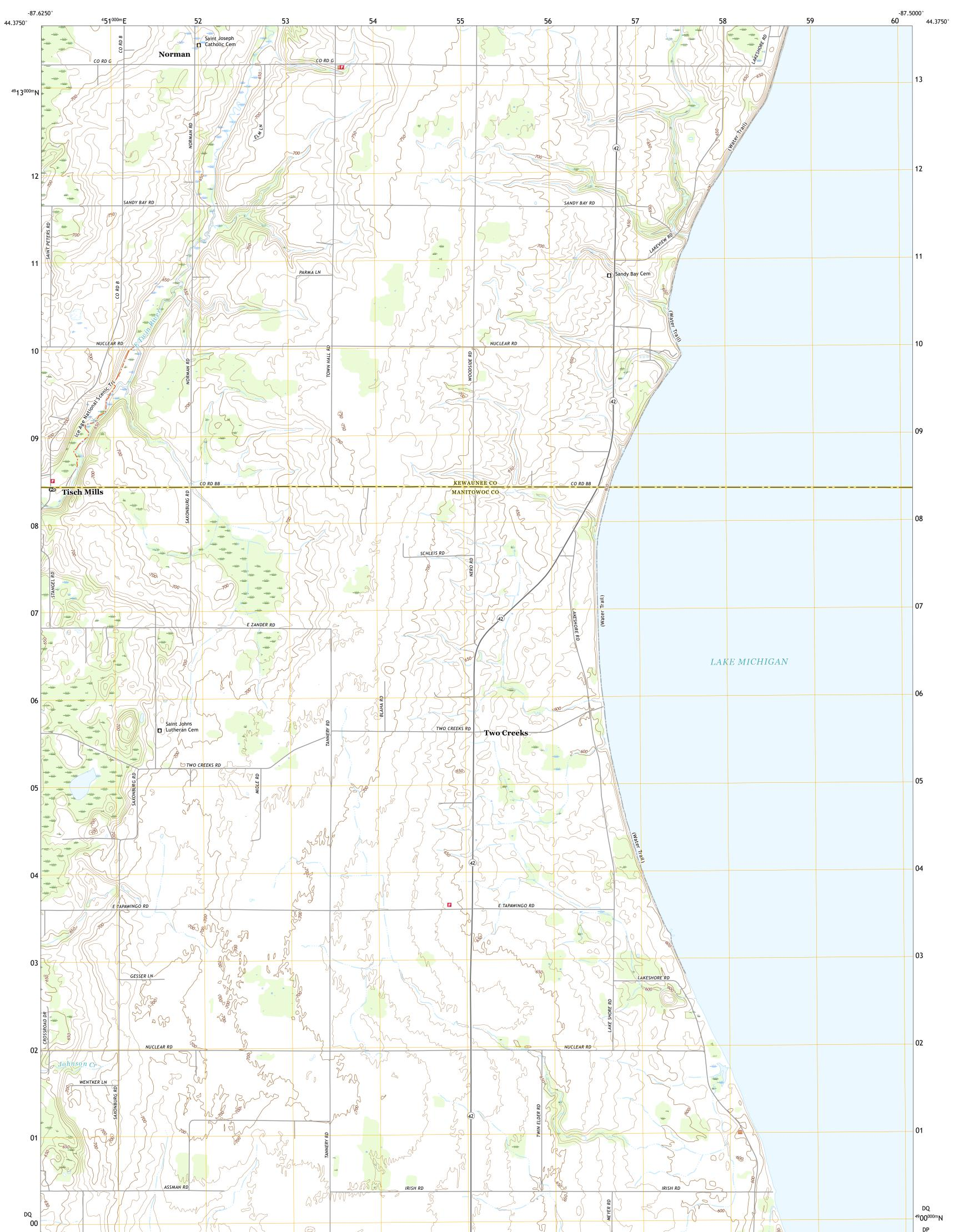
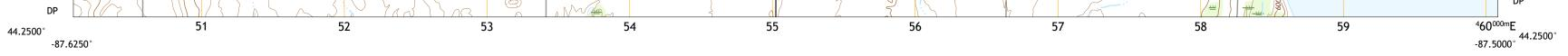


U.S. DEPARTMENT OF THE INTERIOR U.S. GEOLOGICAL SURVEY




TWO CREEKS QUADRANGLE WISCONSIN 7.5-MINUTE SERIES





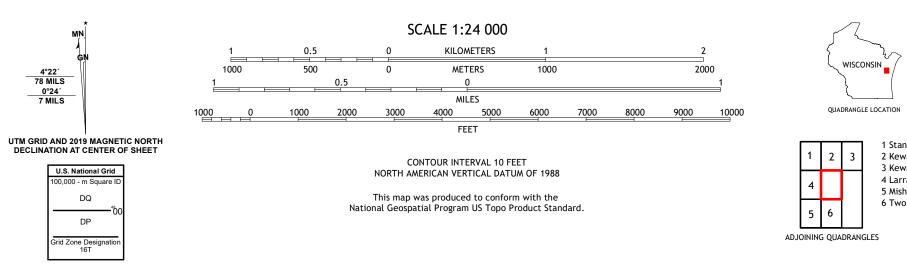
Produced by the United States Geological Survey North American Datum of 1983 (NAD83) World Geodetic System of 1984 (WGS84). Projection and 1 000-meter grid:Universal Transverse Mercator, Zone 16T This map is not a legal document. Boundaries may be generalized for this map scale. Private lands within government reservations may not be shown. Obtain permission before entering private lands.



MN.

4°22′ 78 MILS

0°24′ 7 MILS







1 Stangelville 2 Kewaunee 3 Kewaunee OE E

4 Larrabee 5 Mishicot

6 Two Rivers

