
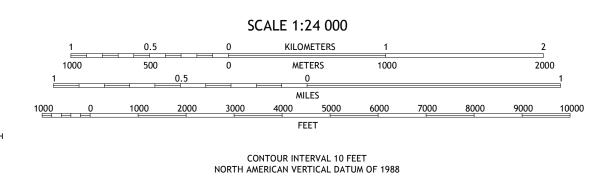


Wetlands

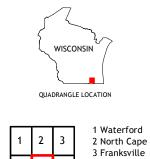


Grid Zone Designati 16T



This map was produced to conform with the National Geospatial Program US Topo Product Standard, 2011.

A metadata file associated with this product is draft version 0.6.18



ADJOINING QUADRANGLES

4 Rochester

5 Sturtevant

6 Silver Lake 7 Paddock Lake

8 Pleasant Prairie



