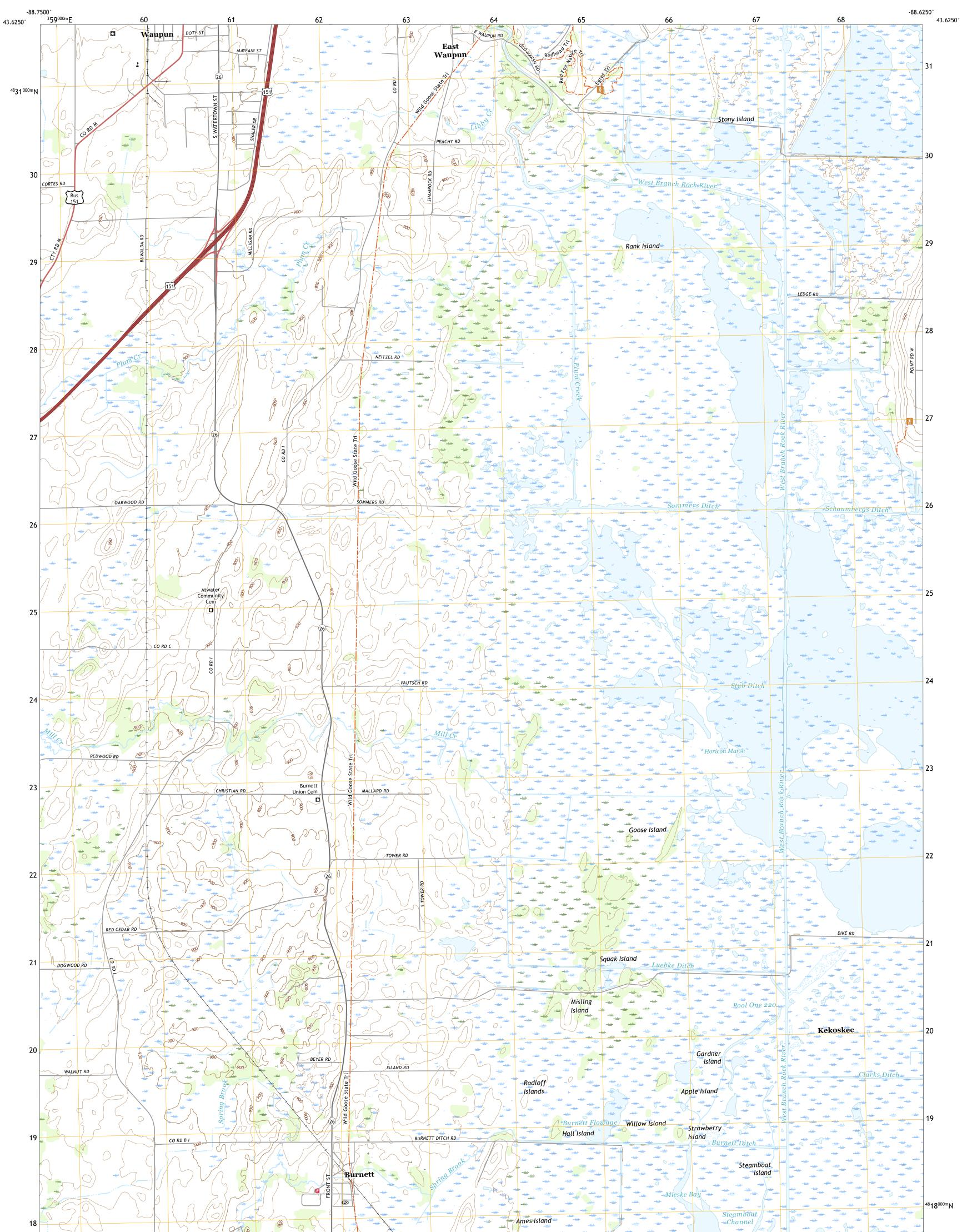


U.S. DEPARTMENT OF THE INTERIOR U.S. GEOLOGICAL SURVEY




WAUPUN SOUTH QUADRANGLE WISCONSIN - DODGE COUNTY 7.5-MINUTE SERIES





Produced by the United States Geological Survey North American Datum of 1983 (NAD83) World Geodetic System of 1984 (WGS84). Projection and 1 000-meter grid:Universal Transverse Mercator, Zone 16T This map is not a legal document. Boundaries may be generalized for this map scale. Private lands within government reservations may not be shown. Obtain permission before entering private lands.

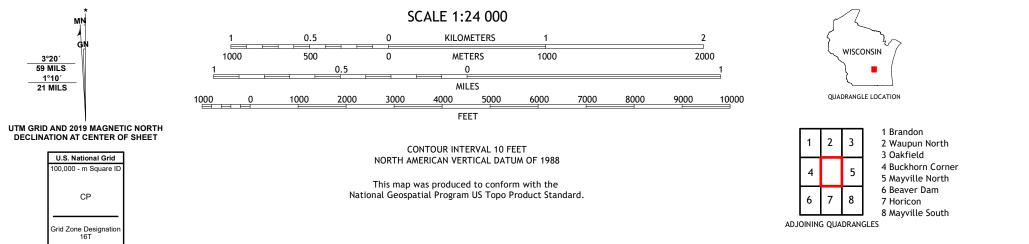


MŅ

CP

3°20′ 59 MILS

1°10′ 21 MILS



ROAD CLASSIFICATION Expressway Local Connector Local Road Secondary Hwy _____ Ramp 4WD US Route State Route lnterstate Route

WAUPUN SOUTH, WI

2022

