


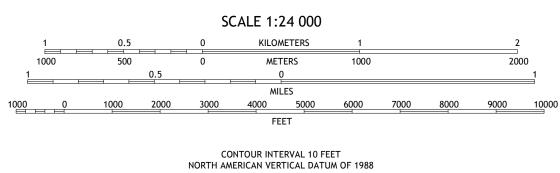
Wetlands



CP

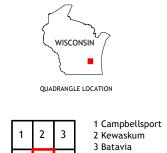
Grid Zone Designation 16T

DP



This map was produced to conform with the National Geospatial Program US Topo Product Standard, 2011.

A metadata file associated with this product is draft version 0.6.18



ADJOINING QUADRANGLES

4 Allenton 5 Newburg

7 Jackson

6 Hartford East

8 Five Corners

