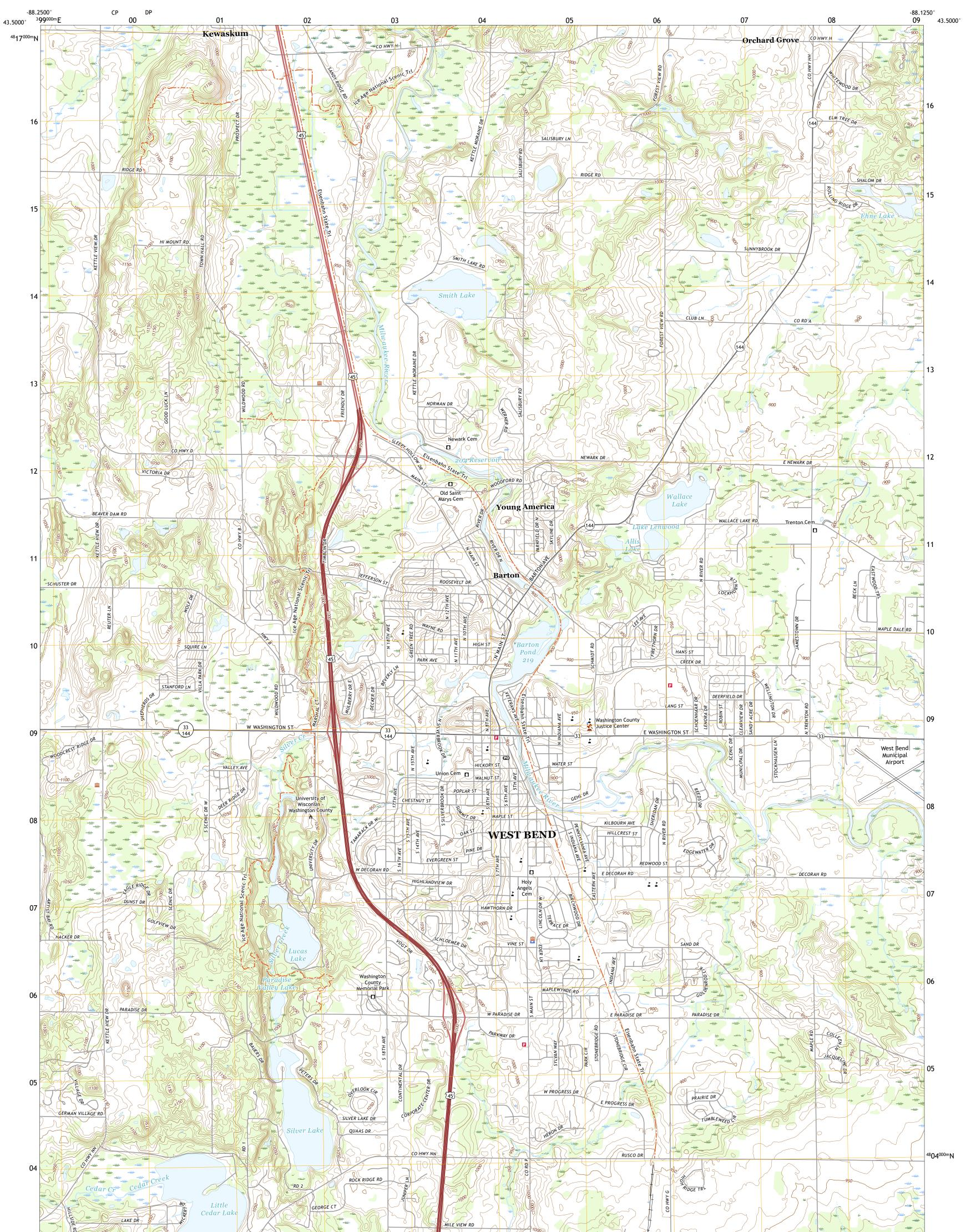


U.S. DEPARTMENT OF THE INTERIOR U.S. GEOLOGICAL SURVEY




WEST BEND QUADRANGLE WISCONSIN - WASHINGTON COUNTY 7.5-MINUTE SERIES





Produced by the United States Geological Survey North American Datum of 1983 (NAD83) World Geodetic System of 1984 (WGS84). Projection and 1 000-meter grid:Universal Transverse Mercator, Zone 16T This map is not a legal document. Boundaries may be generalized for this map scale. Private lands within government reservations may not be shown. Obtain permission before entering private lands.



MN ↑

U.S. National Grid

0,000 - m Squar

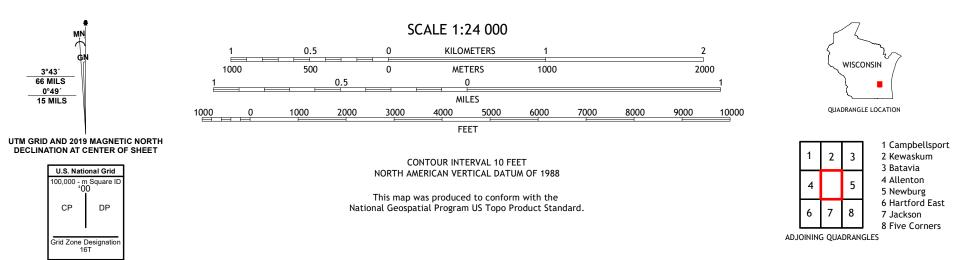
Grid Zone Designati 16T

DP

CP

3°43′ 66 MILS

0°49′ 15 MILS





WEST BEND, WI

2022

