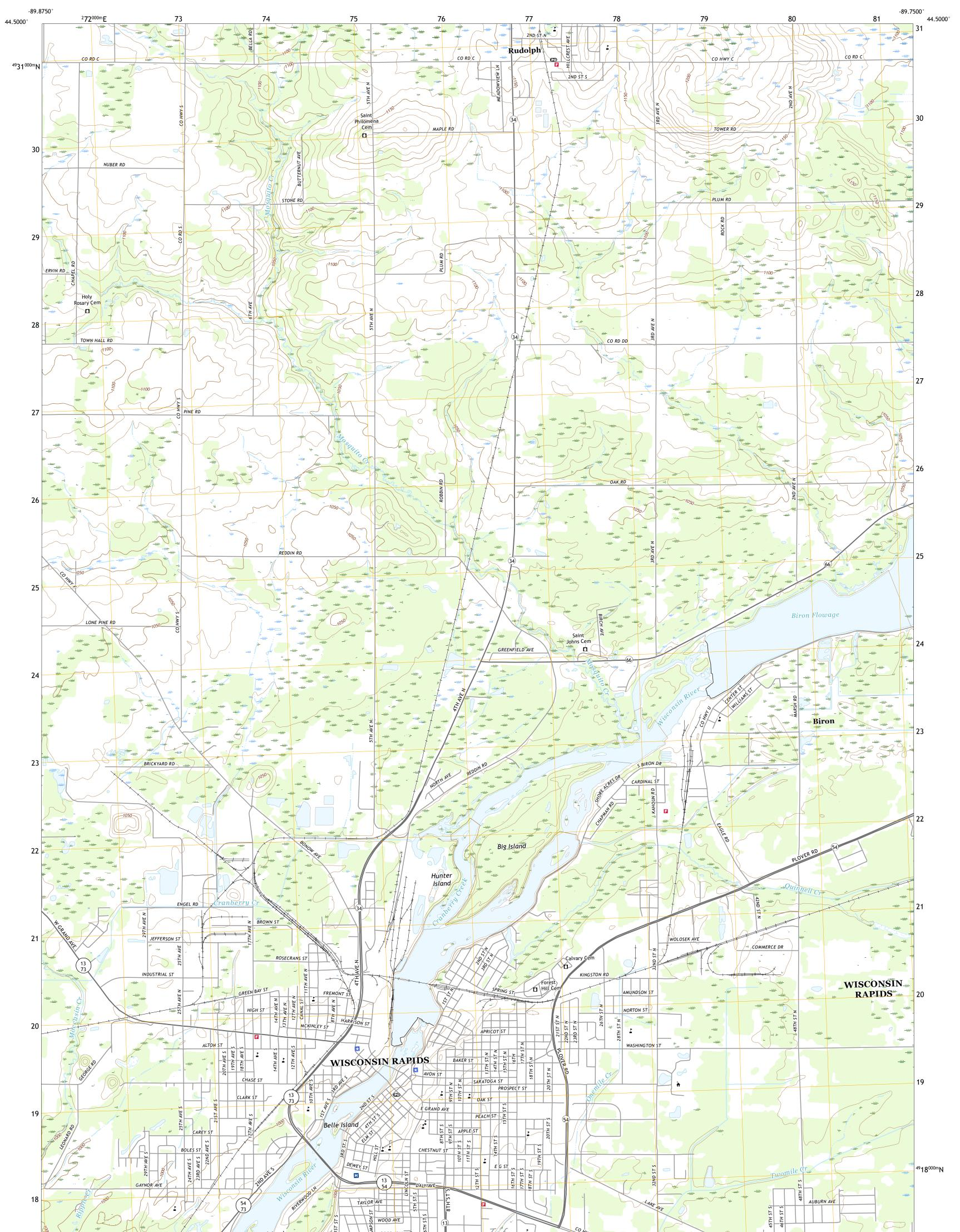



U.S. DEPARTMENT OF THE INTERIOR U.S. GEOLOGICAL SURVEY



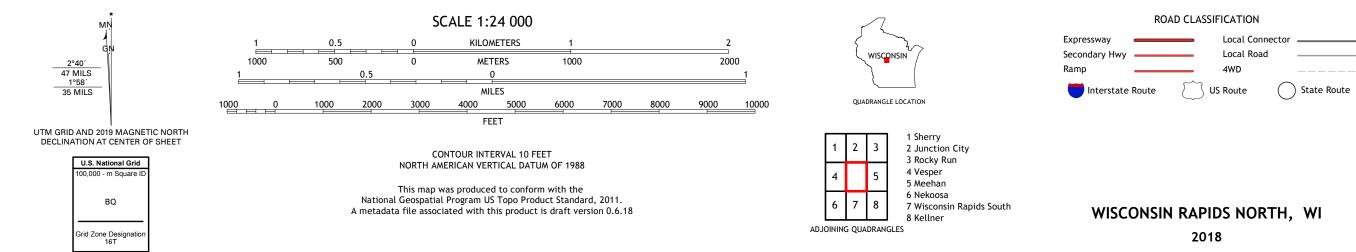
WISCONSIN RAPIDS NORTH QUADRANGLE WISCONSIN - WOOD COUNTY 7.5-MINUTE SERIES





Produced by the United States Geological Survey North American Datum of 1983 (NAD83) World Geodetic System of 1984 (WGS84). Projection and 1 000-meter grid:Universal Transverse Mercator, Zone 16T This map is not a legal document. Boundaries may be generalized for this map scale. Private lands within government reservations may not be shown. Obtain permission before entering private lands.

Imagery......NAIP, July 2017 - November 2017Roads......NAIP, July 2017 - November 2017Roads......National Sureau, 2015 - 2018Names.......GNIS, 1980 - 2018Hydrography.....National Hydrography Dataset, 2007 - 2018Contours.....National Elevation Dataset, 1999Boundaries.....Multiple sources; see metadata file 2016 - 2017Public Land Survey System......BLM, 2017 - 2018Wetlands.....FWS National Wetlands Inventory 2011 - 2013



NSN. 7 6 4 3 0 1 6 4 0 3 9 6 2 NGA REF NO. US GS X 2 4 K 4 9 5 8 3