


This map is not a legal document. Boundaries may be generalized for this map scale. Private lands within government reservations may not be shown. Obtain permission before

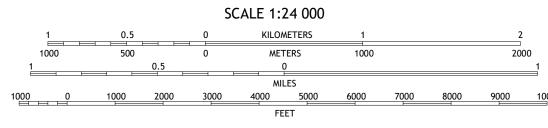
entering private lands.



BR

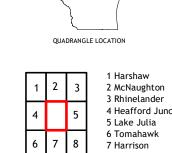
Grid Zone Designation

CR



CONTOUR INTERVAL 10 FEET NORTH AMERICAN VERTICAL DATUM OF 1988

This map was produced to conform with the National Geospatial Program US Topo Product Standard.



ADJOINING QUADRANGLES

8 Parrish



Secondary Hwy

Interstate Route

Ramp

US Route

Local Road

State Route

4WD