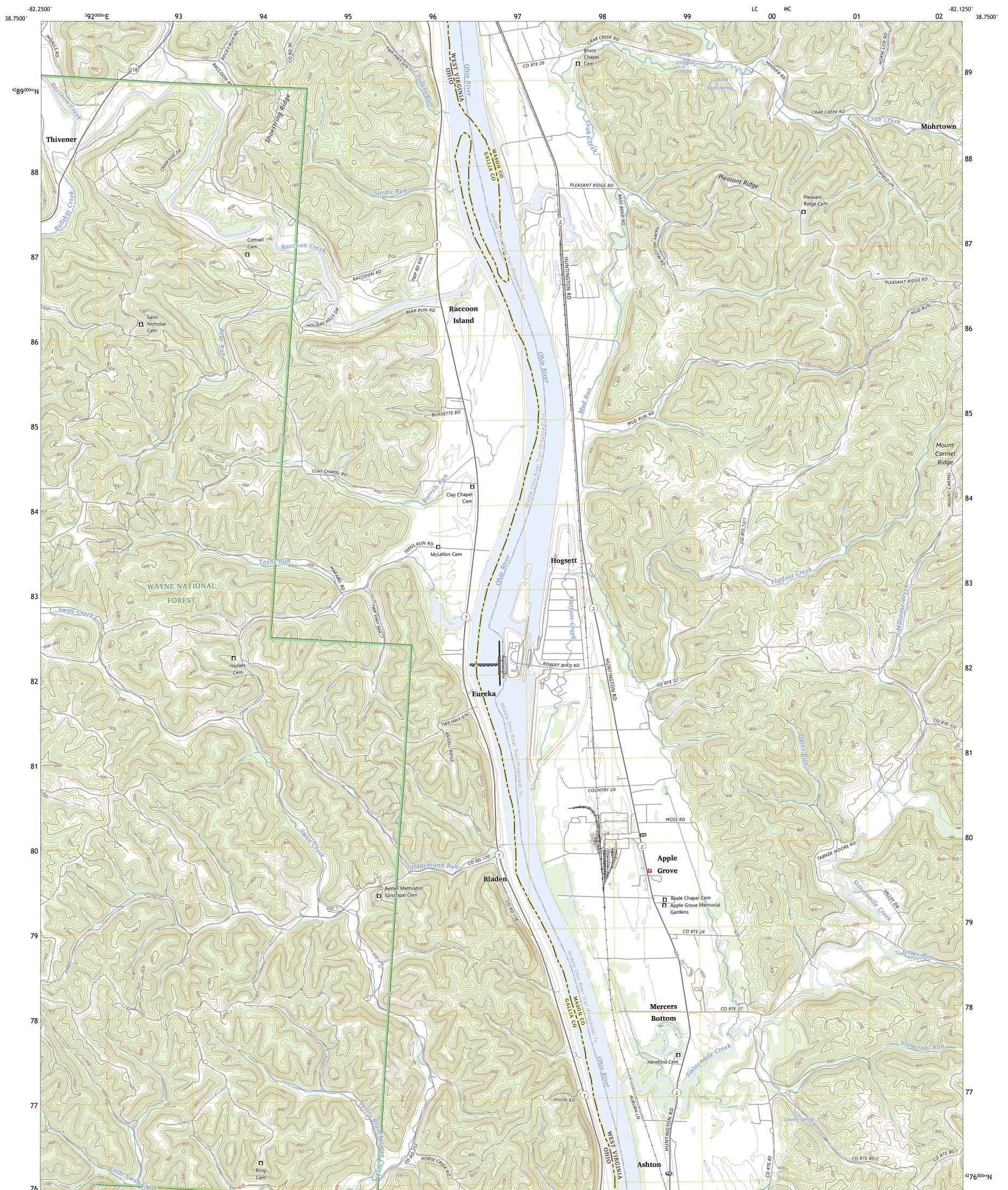


The National Map US Topo

UTS STREET

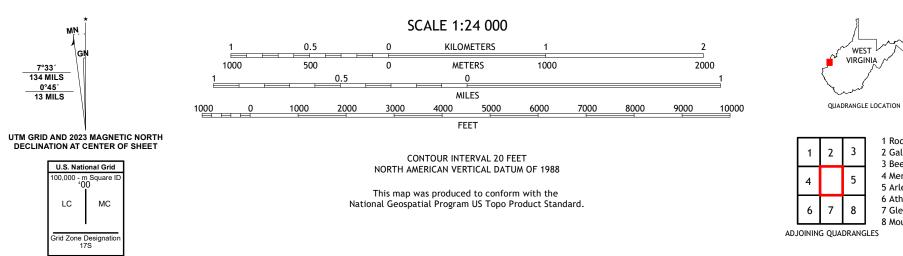
APPLE GROVE QUADRANGLE WEST VIRGINIA - OHIO 7.5-MINUTE SERIES

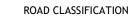




Produced by the United States Geological Survey North American Datum of 1983 (NAD83) World Geodetic System of 1984 (WGS84). Projection and 1 000-meter grid:Universal Transverse Mercator, Zone 175 This map is not a legal document. Boundaries may be generalized for this map scale. Private lands within government reservations may not be shown. Obtain permission before entering private lands.

Imagery.....NAIP, June 2017 - July 2020 Roads.....U.S. Census Bureau, 2016 - 2016 Roads within US Forest Service Lands.......FSTopo Data







Check with local Forest Service unit for current travel conditions and restrictions.

APPLE GROVE, WV, OH

2023

1 Rodney 2 Gallipolis

5

8

3 Beech Hill

4 Mercerville

5 Arlee

6 Athalia 7 Glenwood

8 Mount Olive

